Prepared for: Final Land Development Plan

Project:

## Lower Hill Block A2 Urban Open Space & Curtain Call

Date : March 2023



95 South Tenth Street, Pittsburgh, Pennsylvania 15203 LBA-LA.com 412.488.8822



**Contents** Introduction Project Summary

### SECTION 1: SITE CONTEXT

Location Map Development Program Existing Conditions Context Photos Urban Open Space Master Plan Blocks A2 & B2 Urban Open Space Conceptual Plan Blocks A2 & B2 Urban Open Space Site Plan

### SECTION 2: PROPOSED DESIGN

Subdivision Plan Block A2 Urban Open Space Site Plan Site Grading Plan Artwork Rendered Perspective Views Rendered Aerial View Site Sections



### SECTION 3: DESIGN APPROACH

Universal Accessibility Materials Sustainability Parking & Transportation

## Introduction

This Final Land Development Plan (FLDP) for the A2 Parcel is part of a comprehensive and contiguous Urban Open Space system within the Lower Hill. The A2 Parcel is a 0.57-acre tract that will be primarily a passive green space with an important public art installation that is finally coming to fruition after it was proposed in 2009. The A2 Parcel, and its uses, conform to the recent Preliminary Land Development Plan (PLDP) Amendment approved by City Planning in January 2023.

#### **DESIGN TEAM**

#### **OWNERSHIP TEAM**

LANDSCAPE ARCHITECT:	LBA Landscape Architecture UpStudio (WBE)	APPLICANT:
	AWK Consulting Engineers (MBE) Santangelo & Lindsay (WBE)	OWNER (LAND & IMP
ARTIST:	Hood Design Studio (MBE)	ARTWORK OWNER:
CIVIL ENGINEER:	Cosmos Technologies (MBE) Red Swing (VBE)	
GRANT SUPPORT:	Aspire (WBE)	



INTRODUCTION

#### **PROJECT SUMMARY**

Block A2, Pittsburgh, PA 15219

Lower Hill – Central Business District

**PROJECT LOCATION:** 

**NEIGHBORHOOD:** 

Pittsburgh Arena Real Estate Redevelopment LP (PAR)

1PROVEMENTS): Lower Hill District Conservancy (LHDC)

Sports and Exhibition Authority of Pittsburgh and Allegheny County (SEA)

ZONING:

SP-11

REGISTERED COMMUNITY ORGANIZATIONS: Hill District Consensus Group Hill Community Development Corporation Hill District Collaborative Uptown Partners

#### USE:

Urban Open Space & Artwork

LOT AREA: 0.57 Acres

#### **A2 URBAN OPEN SPACE**

The open space of the A2 Parcel is the easternmost gateway to the Lower Hill's internal and contiguous Urban Open Space that stretches westward from this point to Frankie Pace Park. Situated at the corner of Wylie and Crawford Streets, the A2 Parcel is a welcoming connection to Crawford Square and the larger, historic Hill District Neighborhood to the east, and historic and cultural sites such as the August Wilson House and Freedom Corner nearby. The focus of the green space focus is a significant public art installation, Curtain Call, designed by Hood Design Studio. The art celebrates, in a meaningful way, the legacy and history of Hill Neighborhood over generations and celebrates the culture and life of Pittsburgh's African American community, among other ethnicities.

The landscape design is molded into the site's steep topography and uses a series of serpentine pathways to facilitate universal accessibility within the green space. It draws on the Lower Hill PLDP's sustainability strategies (Section 2.3), using the open space for stormwater management and infiltration and Urban Open Space plantings and materials palette (Section 7).



**PROJECT SUMMARY** 

The Urban Open Space Sustainability Goals Include:

- Using permeable paving and planting areas to minimize stormwater impacts.
- Enhancing the urban tree canopy to reduce urban heat island effects.
- Using a native plant palette to reduce water demand, maintain, and create habitat.
- Creating cohesive planting areas to create habitat/pollinator opportunities.

#### **CONNECTIVITY & GATHERING**

Since Curtain Call is the primary focus of the A2 Green Space, the setting is primarily passive. A central walkway using diagonal and serpentine forms traverses the topography and provides an accessible route that overcomes the site's 31+ feet of grade change. There is a large terrace at Crawford Street that provides not only views of the Curtain Call but the city beyond. This terrace is a primary gathering place for the community, the entry to Curtain Call, and the green space below. A second terrace is at the mid-block area between the A2 Parcel and the future B2 Open Space Parcel that will extend the green space westward. The B2 Open Spaces' intended use will be programmed as a Community Park. The Mid Block Terrace will function as a welcoming plaza and gathering place for small events and other community functions as well as a connection to a planned pedestrian and service alley connecting Wylie Avenue and Centre Avenue.



**PROJECT SUMMARY** 

The landscape comprises the central walkway and a longitudinal walk along the southern edge that provides frontage for Parcel A1, a future residential block. A series

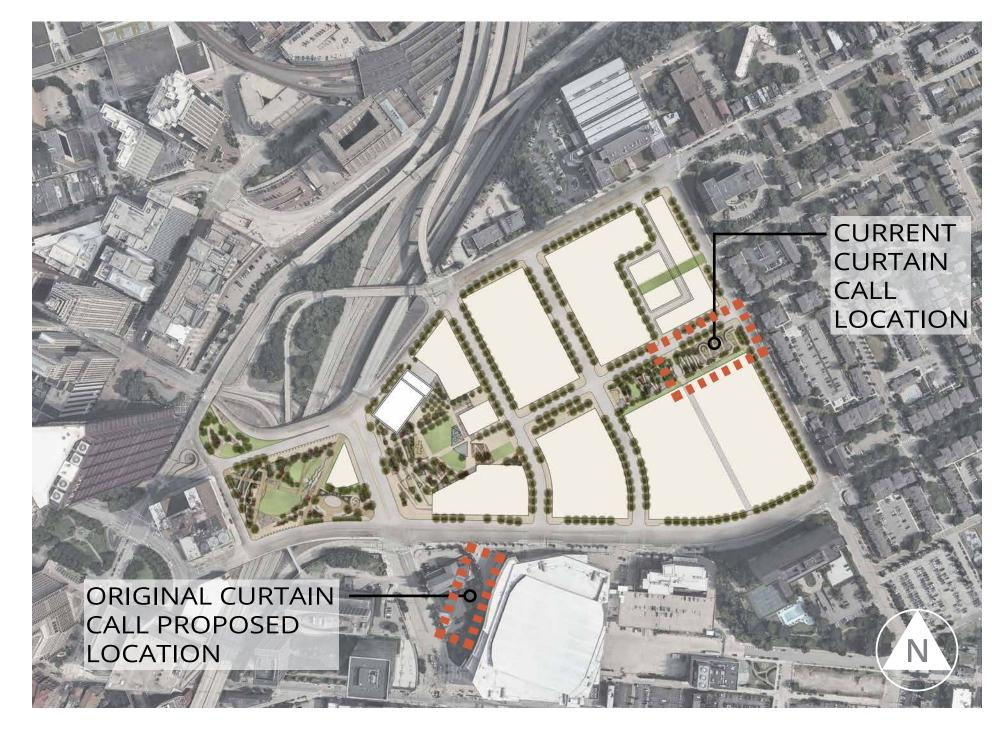
of terraced seat walls and steps articulate with the site's grade and traverse through the hillside and rain gardens.

#### **HISTORICAL CONTEXT & PROJECT GOALS**

The Hill District is one of Pittsburgh's most historic neighborhoods rich in art and culture. From the 1920s to 1950s, the Hill was a vibrant community where residents and visitors of diverse ethnic backgrounds came together to listen to jazz, work, worship, watch sports, and tell stories. The Hill District was a center for abolition and Black Nationalism and home to the Negro Baseball League. Overtime, the neighborhood experienced system disinvestment, which ultimately lead to the URA to create a plutocratic planning process that would replace existing homes and displace residents with the promise of a new cultural district. The intention of the Master Plan for the New Pittsburgh Arena and the Garden Passage Art Project is to re-integrate the Hill District's historical and cultural legacy through artwork and landscape without displacing existing residents and businesses. Originally isolated next to the Arena, the new Curtain Call artwork location features prominently in the Master Plan. It serves as a gateway to the neighboring community and champions the Hills legacy.



**PROJECT SUMMARY** 



This diagram shows the previous location of Cutain Call when it was originally designed near PPG Paints Arena and the new location in Block A2.

#### **CURTAIN CALL**

'Curtain Call' is inspired by the full-stage panorama of the Hill District by David Gallo Walter that served as a backdrop for all 10 plays in August Wilson's Pittsburgh Cycle at the Kennedy Center. It also is a call to the residents of the Hill District to make them visible in this newly constructed entertainment landscape.

Three large-scale curved structures emanate from a terraced rain garden on the corner of Wylie Avenue and Crawford Street. Their form heightens the visitor experience of the sloped terrain and proposed landscape rain garden. The curved forms are composed of a modular steel framework supporting layers of angled glass panel. Images and photographs of people and places in the Hill District and its surroundings are collected by the artist team, and digitally laminated with the glass panels. Like in a picture frame they represent memory and time past, however the semi-opacity of the glass images allows visitors to look through the glass and overlay the past onto present surroundings. A quilted curtain skin emerges over time. Curtain Call cements the Hill's memories in space and time. The curved



**PROJECT SUMMARY** 

structure spatially shape the rain garden catchment zones and garden. The curtain will become a beautiful quilt created and cared for by community members.

Over the past decade, Hood Design Studio has worked with local resident, Terri Baltimore, to collect local photographs. These image collection campaigns utilized existent organizations, annual festivals, and cultural/community centers to collect, archive and scan roughly 600 photographs. Our image archive also encompasses historical collections, (Tennie Harris, Carnegie Mellon), providing a deep and rich base from which to weave the Hill's story.

The patterned curtain provides a backdrop for the vibrant arts and culture that are part of the Hill District. To augment the project's visual experience, Curtain Call, samples rhythm and blues songs that feature "rain" in their lyrics, and are amplified in one of the curtain areas, merging art and ecology; as visitors walk through the raingardens, the story of the Hill, its history and its sound is told; its community members empowered and celebrated at their 'curtain call'.

#### LANDSCAPE & STORMWATER MANAGEMENT

A rain garden landscape is proposed to make the best use of the downhill slope and the rainwater runoff from the upper plazas. Native plants or plants that grow well in the Pittsburgh area are suggested for this site. Tall Green Ash trees will give height, shade, and fall color to the site. Dogwoods, Eastern Redbuds, and Serviceberry will show seasonal interest as understory trees throughout the year. The bark of the canopy and understory trees and stems of the Red Osier dogwoods and Witchazel will give color and form during the winter months. The catchment zones will be planted with wetland planting to slowly infiltrate water before it passes to the next catchment zone or into the ground.

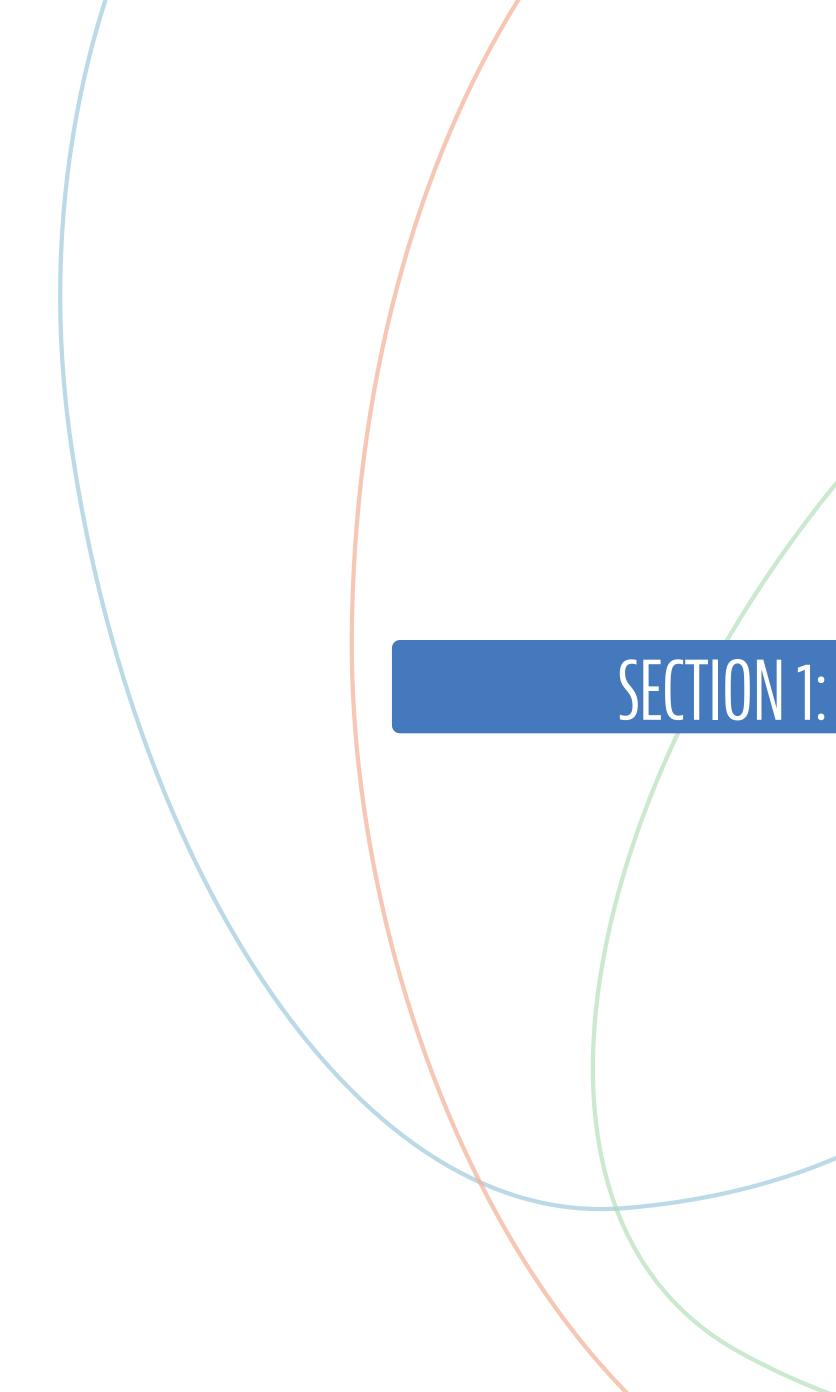


**PROJECT SUMMARY** 

#### MATERIALS

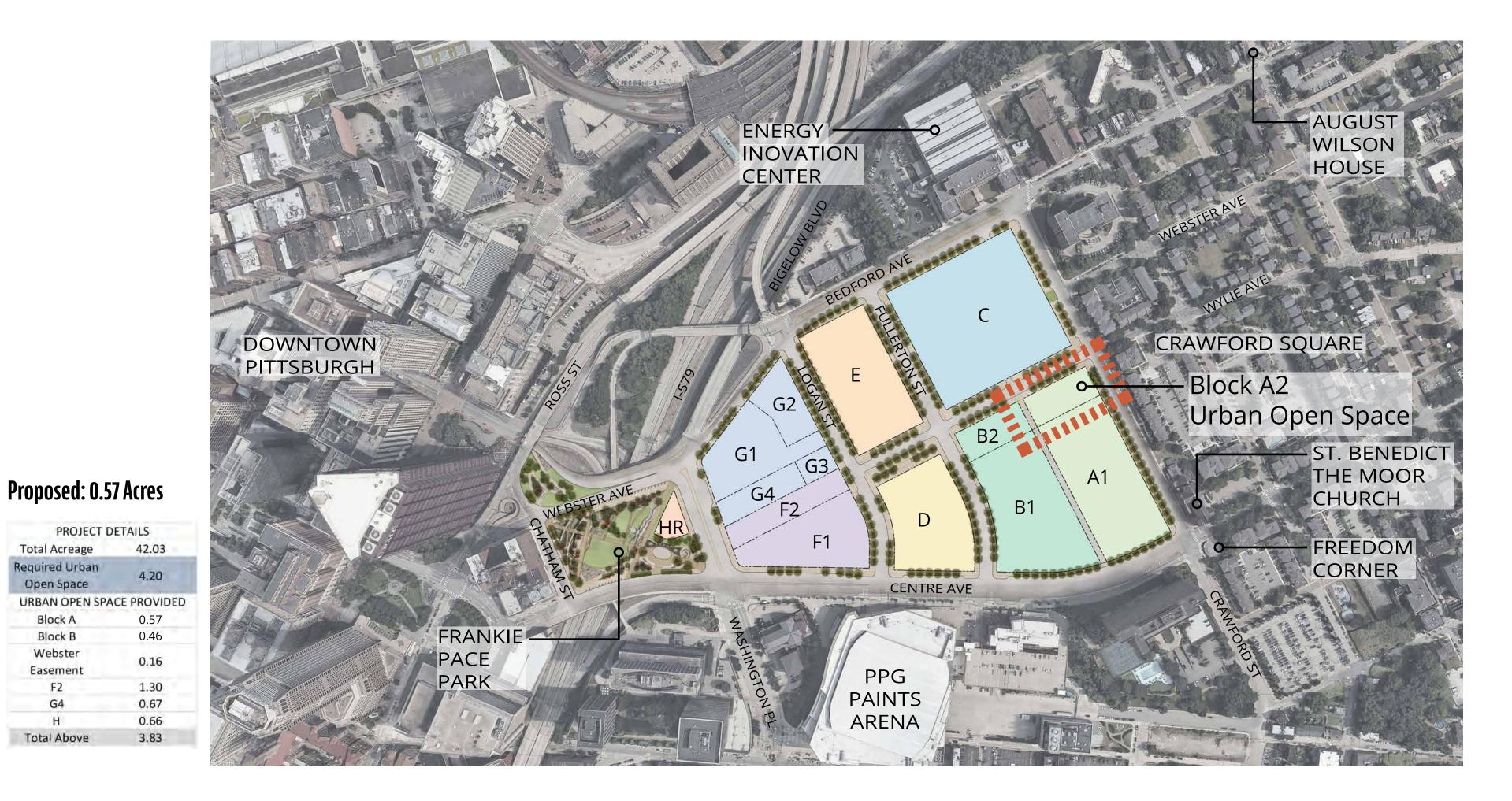
The custom curtain wall structure is composed of a steel frame to support tempered laminated glass panels with artwork imagery digitally printed on an SBG interlayer. Fascia will cover the frame post bases and reconcile the difference in elevation between the beginning and end of each Curtain Call area. Wood benches provide seating opposite the curtain in each terraced space.





### SECTION 1: SITE CONTEXT

## Master Plan Location Map





PROJECT DETAILS

**Total Acreage** 

**Required Urban** 

Open Space

Block A

Block B

Webster

Easement

F2

G4

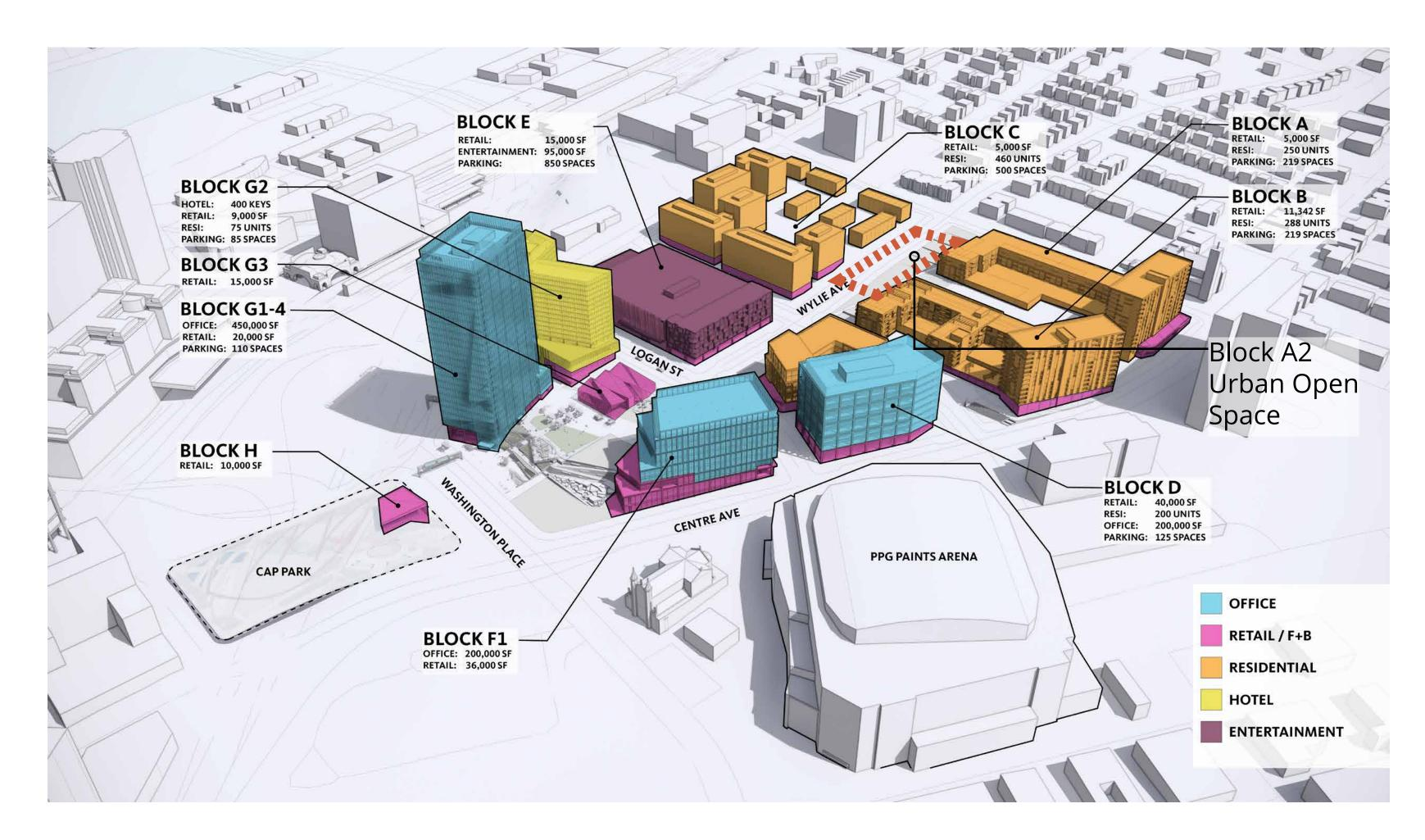
H

Total Above

SECTION 1: SITE CONTEXT / MASTER PLAN LOCATION MAP



## Master Plan Location Map





### SECTION 1: SITE CONTEXT / MASTER PLAN DEVELOPMENT PROGRAM





### SECTION 1: SITE CONTEXT / EXISTING CONDITIONS

#### **CRAWFORD SQUARE**

#### ST. BENEDICT THE MOOR CHURCH

CENTRE ALE

#### Block A2 Urban Open Space

POP DO

CRAWFORD ST

60800 808

JUNES

FREEDOM CORNER





IMAGE 1 View from corner of Wylie Ave & Crawford St looking northeast



IMAGE 2 View from corner of Wylie Ave & Crawford St looking southeast



IMAGE 3 View from Wylie Ave looking Downtown





IMAGE 4 View from Wylie Ave looking north



### SECTION 1: SITE CONTEXT / CONTEXT PHOTOS



IMAGE 5 View from corner of Wylie Ave & Crawford St





### SECTION 1: SITE CONTEXT / URBAN OPEN SPACE MASTER PLAN



# Blocks A2 & B2 Urban Open Space Conceptual Plan

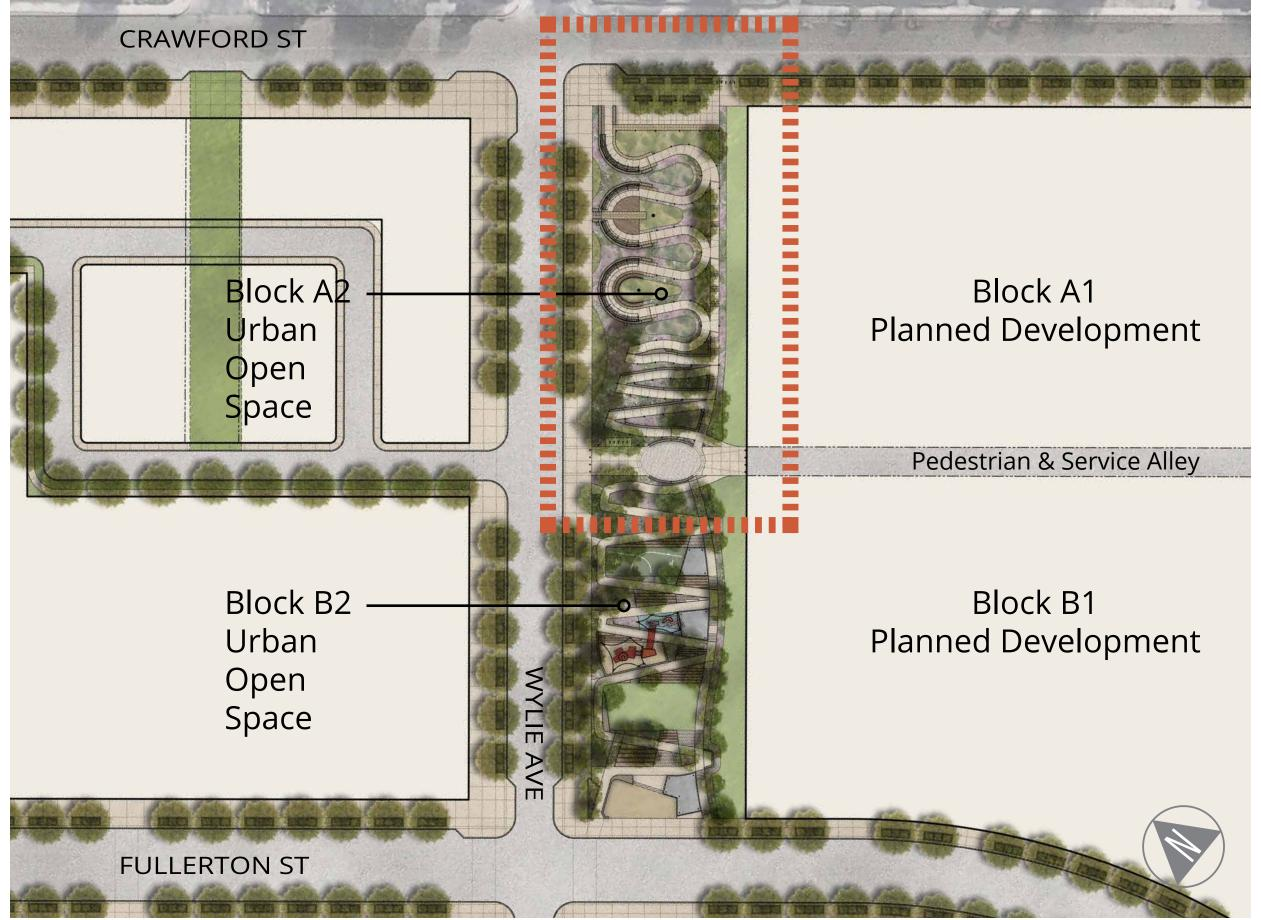
#### **BLOCK A2 - PHASE 1: CURTAIN CALL**

- Garden Passageway
- Artwork
- Gardens
- Mid-block access point and plaza

#### **BLOCK B2 - PHASE 2: COMMUNITY OPEN SPACE**

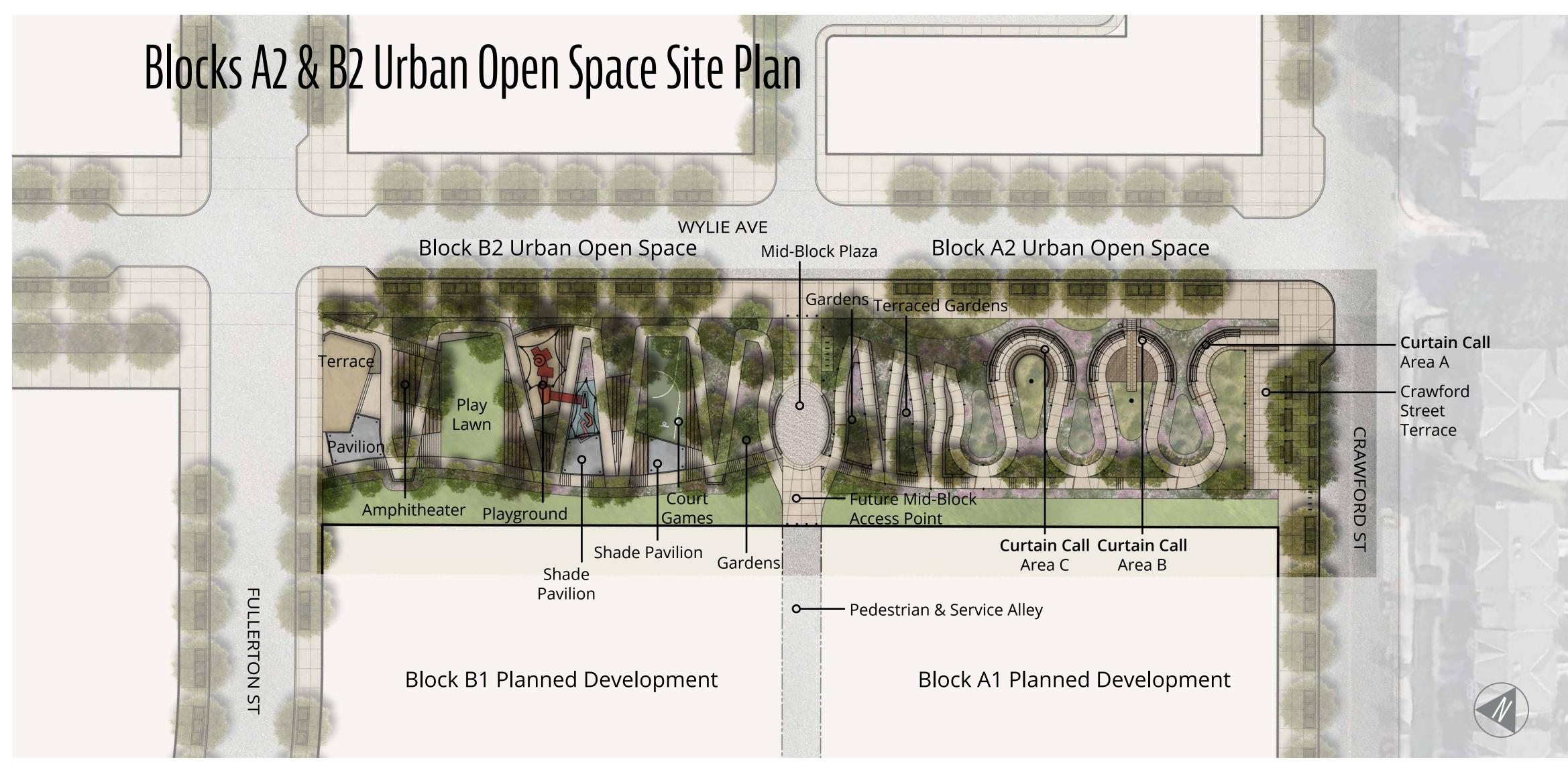
- Family gathering areas
- Playground and court game areas
- Plaza and pavilions
- Gardens







SECTION 1: SITE CONTEXT / BLOCKS A2 & B2 URBAN OPEN SPACE CONCEPTUAL PLAN





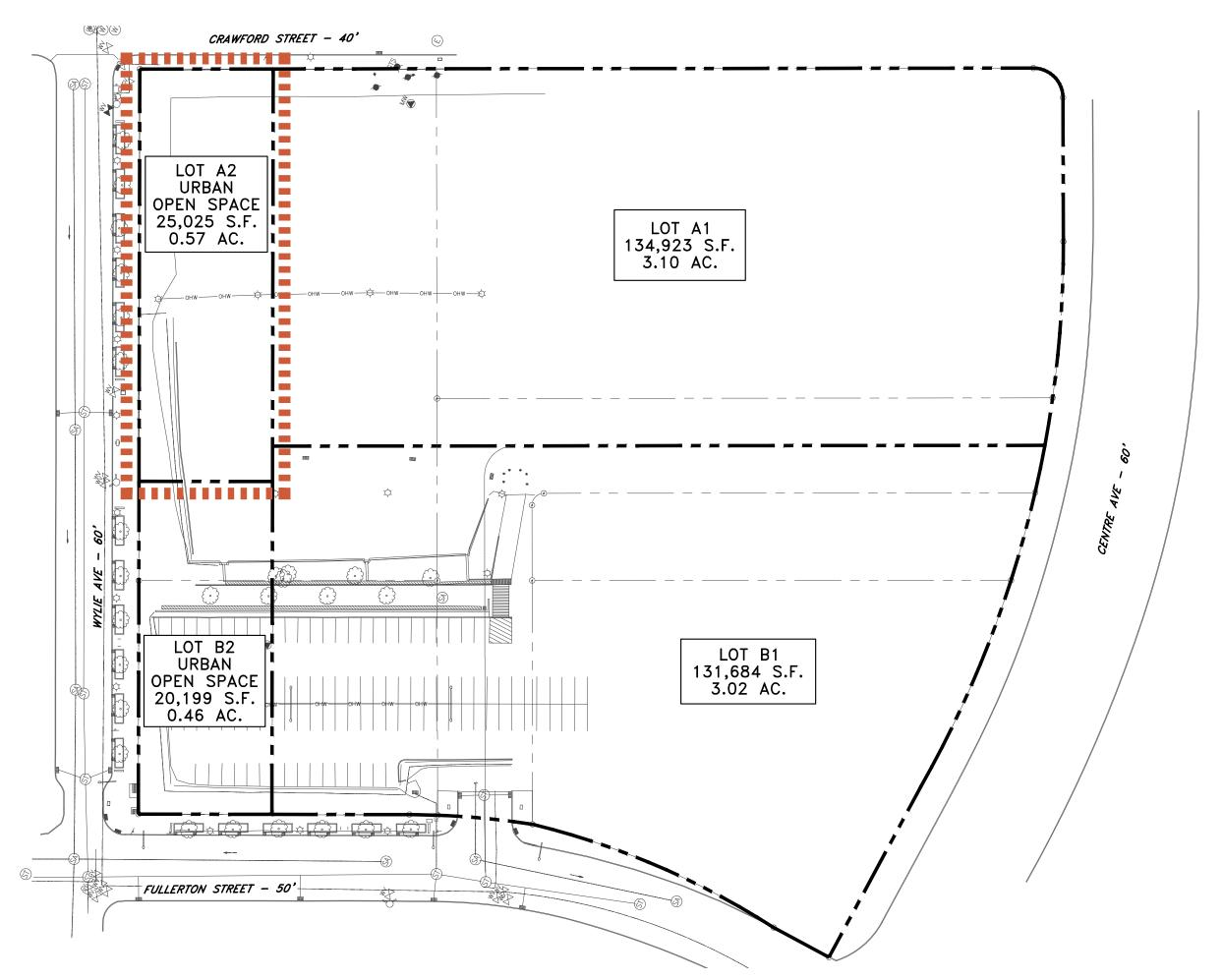
SECTION 1: SITE CONTEXT / BLOCKS A2 & B2 URBAN OPEN SPACE SITE PLAN





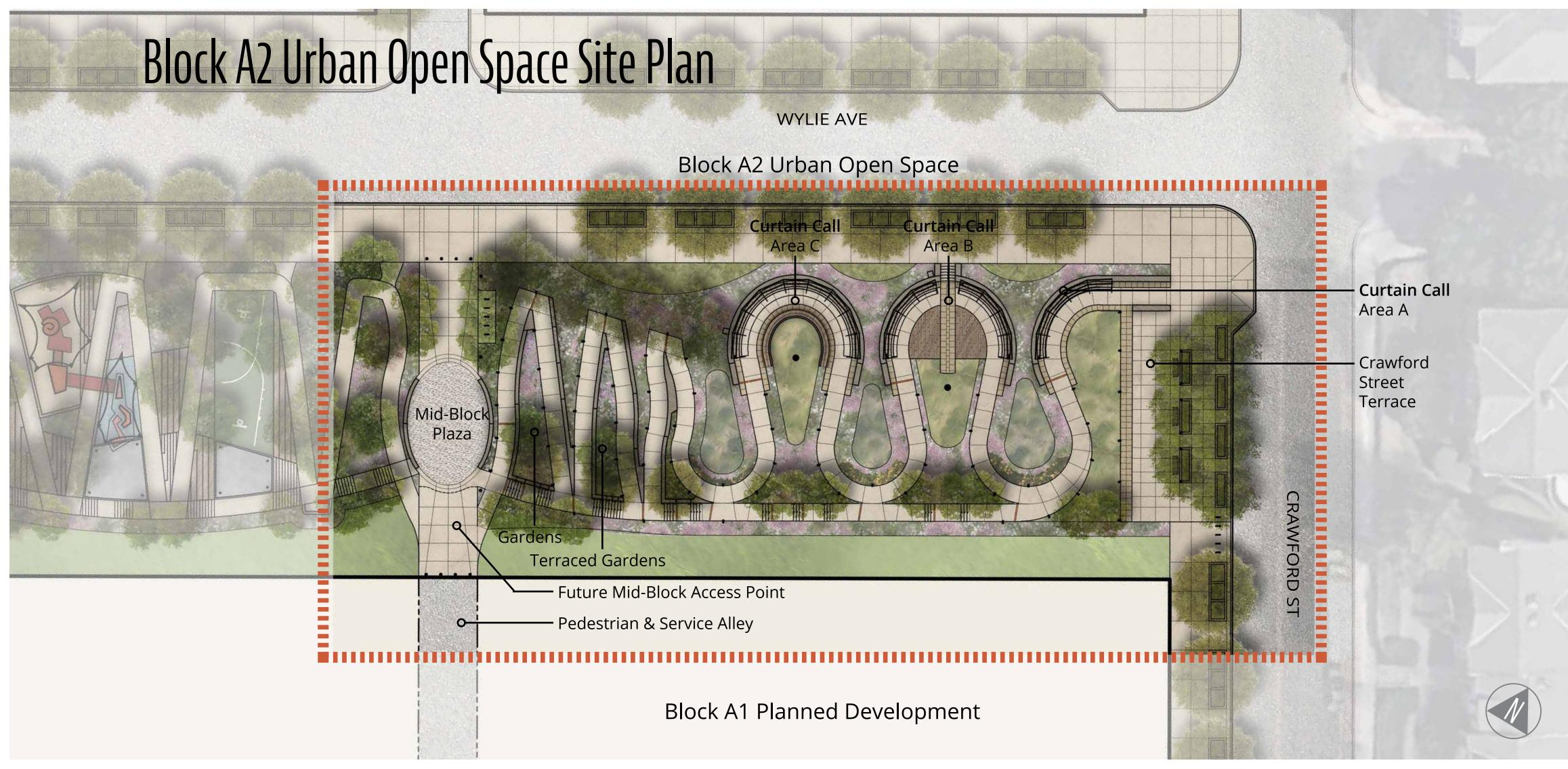
### SECTION 2: PROPOSED DESIGN

# Subdivision Plan





### SECTION 2: PROPOSED DESIGN / SUBDIVISION PLAN

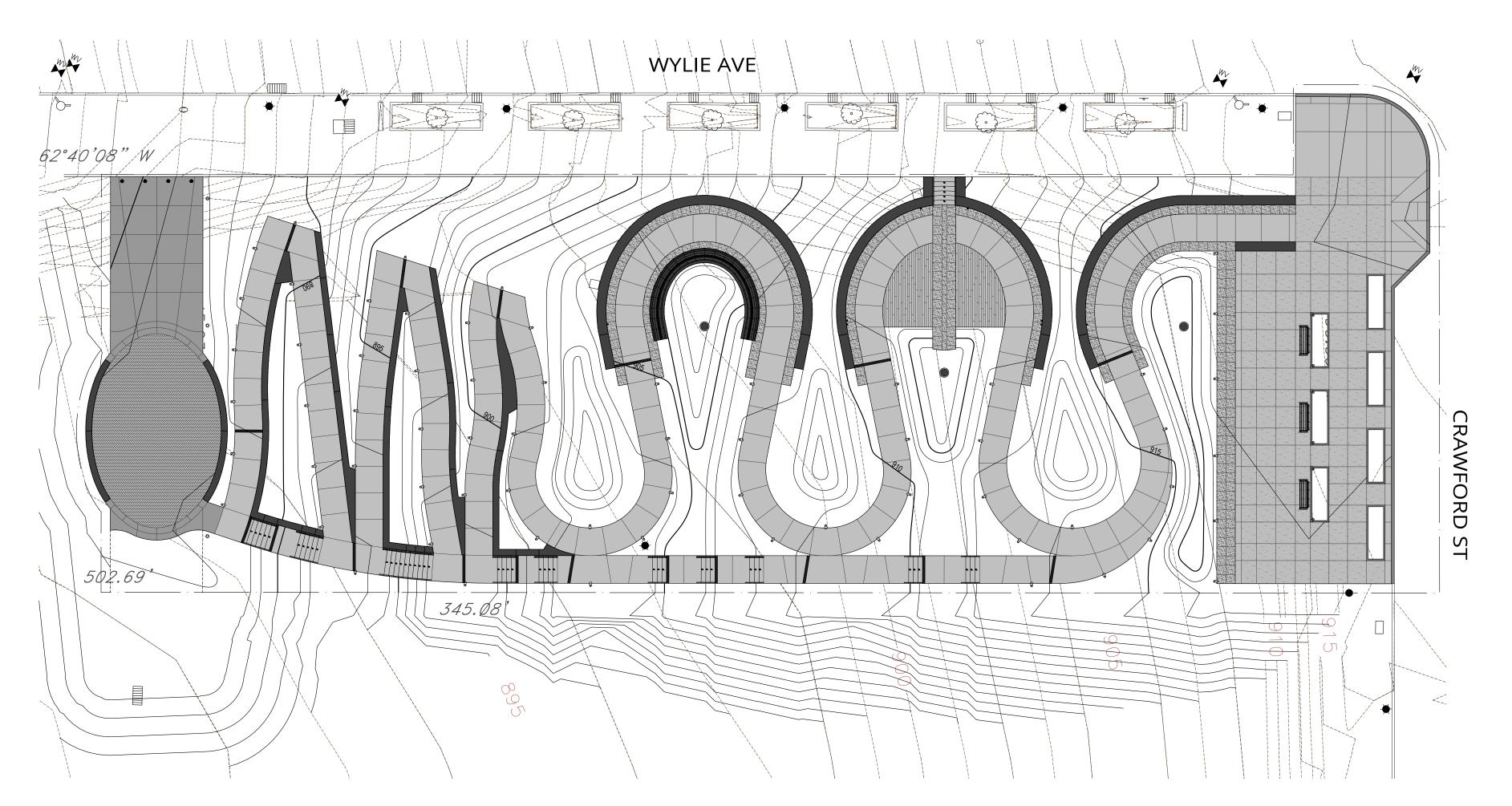




SECTION 2: PROPOSED DESIGN / BLOCK A2 URBAN OPEN SPACE SITE PLAN



# Site Grading Plan

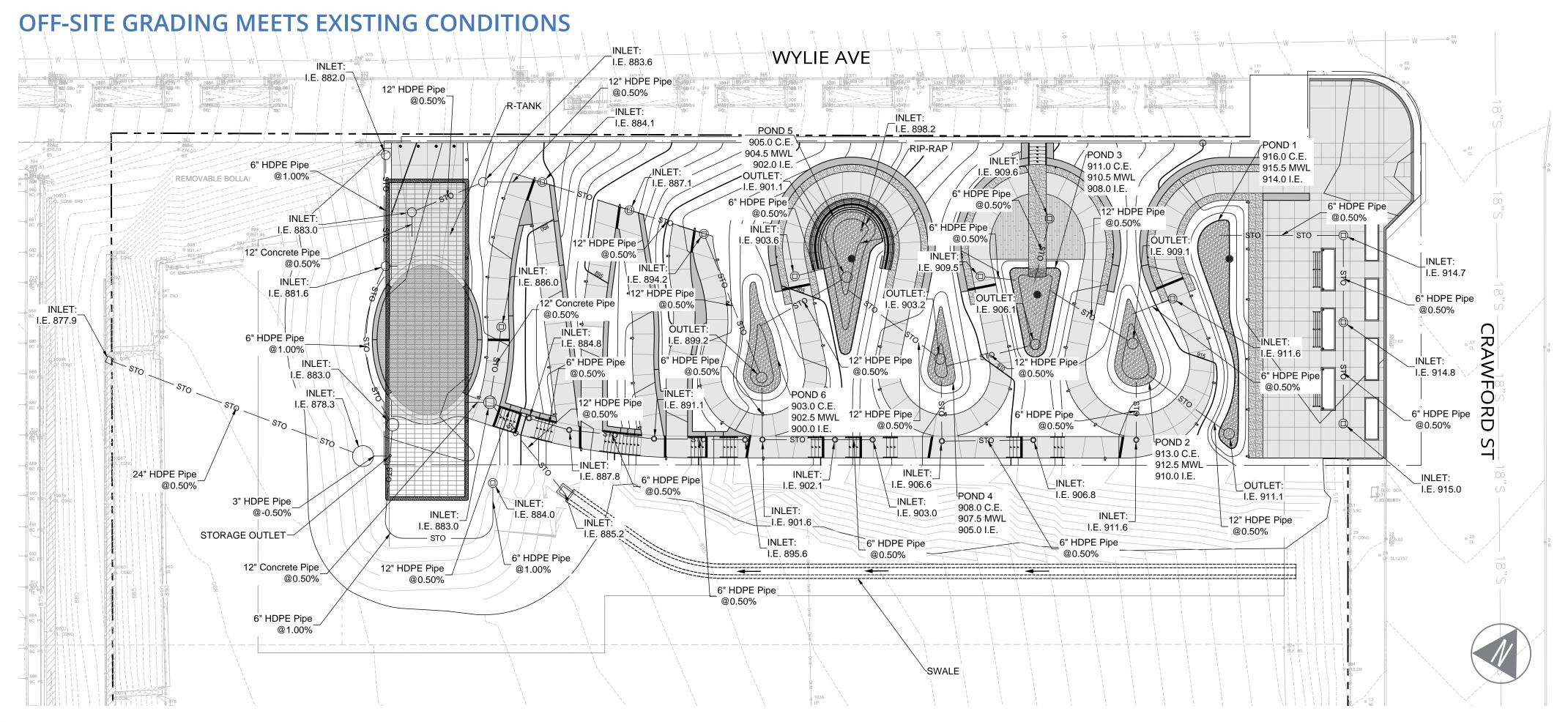




SECTION 2: PROPOSED DESIGN / SITE GRADING PLAN



# Grading & Stormwater Plan






### SECTION 2: PROPOSED DESIGN / GRADING PLAN

## Artwork





SECTION 2: PROPOSED DESIGN / ARTWORK



Curtain Area C

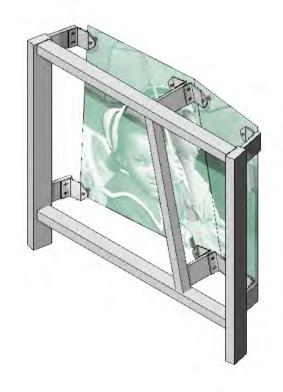




SECTION 2: PROPOSED DESIGN / ARTWORK

Curtain Area A

## Artwork Structure

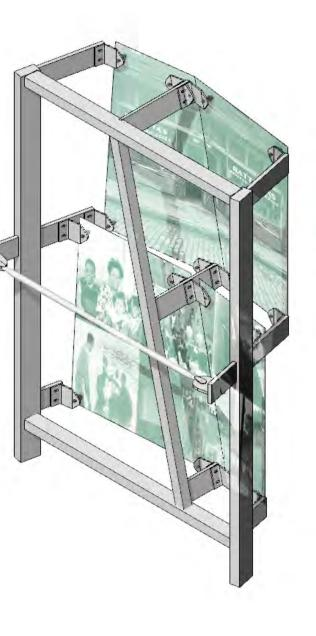


Frame and Glass Panel Module Curtain Area A 1 Layer

Three large-scale curved structures emanate from a terraced rain garden. The curved forms are composed of modular units, steel framework supporting layers of angled glass panel. Fascia will cover the frame post bases and reconcile the difference in elevation between the beginning and end of each Curtain Call area.



SECTION 2: PROPOSED DESIGN / ARTWORK





Frame and Glass Panel Module Curtain Area B 2 Layers

Frame and Glass Panel Module Curtain Area C 3 Layers


# Image Collection

#### **COMMUNITY ENGAGEMENT**

Over the past decade, Hood Design Studio has worked with local resident, Terri Baltimore, to collect local photographs.

These image collection campaigns utilized existent organizations, annual festivals, and cultural/community centers to collect, archive and scan roughly 600 photographs.








SECTION 2: PROPOSED DESIGN / ARTWORK

# Image Collection

#### **IN TOTAL**

Images and photographs of people and places in the Hill District and its surroundings are collected by the artist team, and digitally laminated with the glass panels.

Like in a picture frame they represent memory and time past, however the semi-opacity of the glass images allows visitors to look through the glass and overlay the past onto present surroundings. A quilted curtain skin emerges over time.





SECTION 2: PROPOSED DESIGN / ARTWORK


## Image Collection Content



Family Photos



SECTION 2: PROPOSED DESIGN / ARTWORK






Historical Photos

Teenie Harris Archive

# Glass Samples



Front

Back

#### Color Image Printed on Inerlayer Full Scale

#### MATERIALS

The custom artwork glass is made from low-iron tempered glass with artwork printed direct to glass with ceramic frit and laminated with an exterior Sentry Glass interlayer. Since the glass imagery is semi-opaque, visitors can overlay the past photos onto the present landscape beyond. The images are visible from both sides of the artwork- sidwalk and garden path.



SECTION 3: URBAN OPEN SPACE DESIGN APPROACH GOALS / MATERIALS / THEATRICAL LIGHTING AT CURTAIN CALL





Front

Back

#### Black and White Image Printed on Interlayer Full Scale

## Artwork Materials





Compression Struts

Structural Steel Artwork Frame

#### MATERIALS

The custom curtain wall structure is composed of a steel frame to support tempered laminated glass panels with artwork imagery. Stainless steel fascia will cover the frame post bases and reconcile the difference in elevation between the beginning and end of each Curtain Call area.



SECTION 3: URBAN OPEN SPACE DESIGN APPROACH GOALS / MATERIALS / THEATRICAL LIGHTING AT CURTAIN CALL







Glass Support Hardware

Brushed Stainless Steel Fascia

# Artwork Lighting





SECTION 3: URBAN OPEN SPACE DESIGN APPROACH GOALS / MATERIALS / THEATRICAL LIGHTING AT CURTAIN CALL

## Artwork Lighting



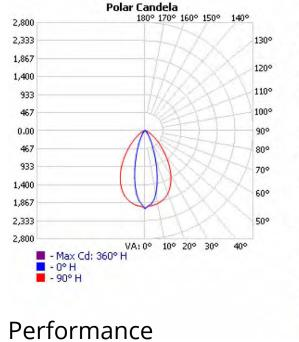
Theatrical Light Pole Curtain Area A, B, & C In rain garden Dusk to Dawn Timer

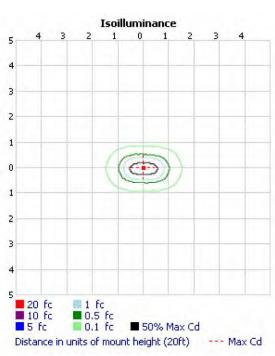


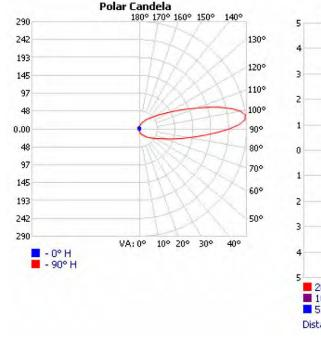
Theatrical Flood Light Curtain Area A, B, & C In rain garden Dusk to Dawn Timer



Theatrical Artwork Downlighting Curtain Area A, B, & C Along Artwork Fascia Dusk to Dawn Timer





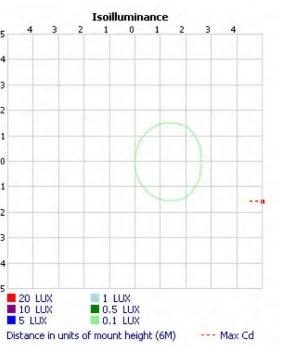


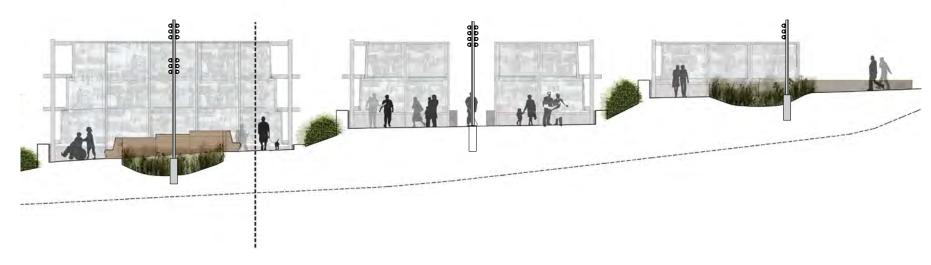


SECTION 3: URBAN OPEN SPACE DESIGN APPROACH GOALS / MATERIALS / THEATRICAL LIGHTING AT CURTAIN CALL



Plan View Curtain Call Area A, B, & C

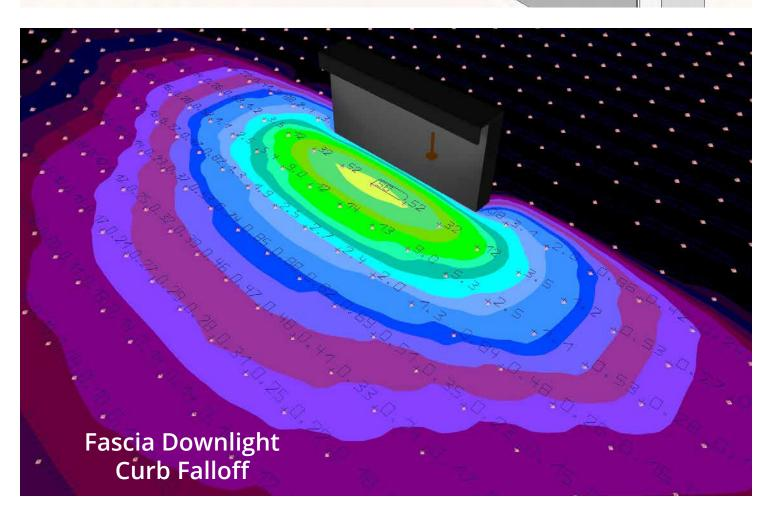




**Section View** Curtain Call Area A, B, & C Theatrical Lighting

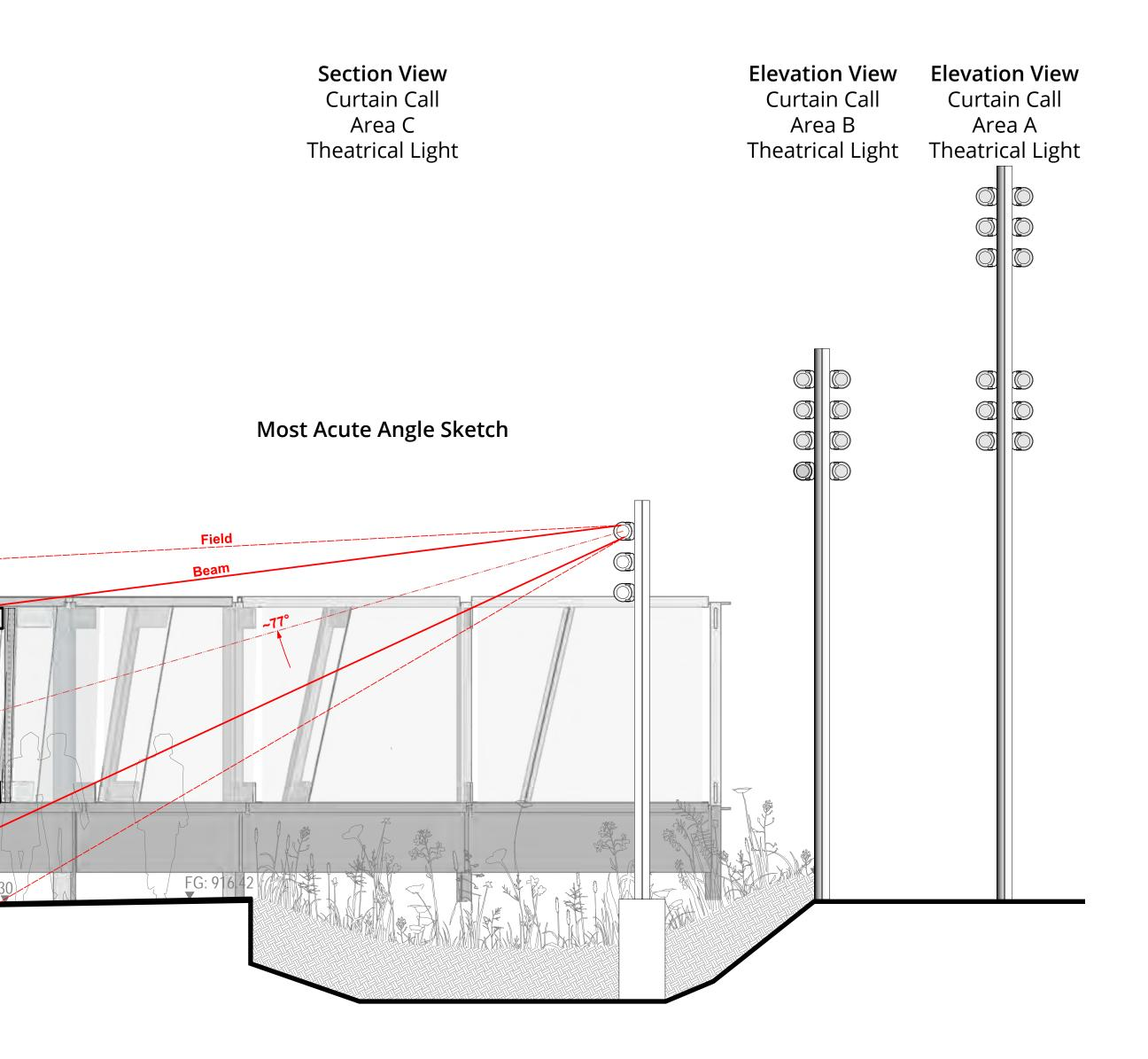
### Artwork Lighting







### SECTION 3: URBAN OPEN SPACE DESIGN APPROACH GOALS / MATERIALS / THEATRICAL LIGHTING AT CURTAIN CALL



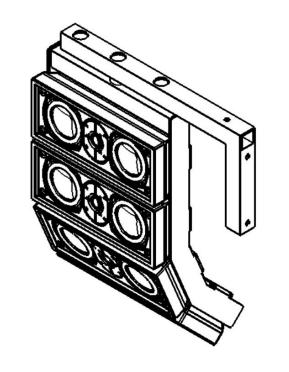
## Artwork Audio

I Can't Stand the Rain Words & Music by Ann Peebles, Bernard Miller & Don Bryant









To augment the artwork, rhythm and blues songs that feature "rain" in their lyrics are aplified in Curtain Area B

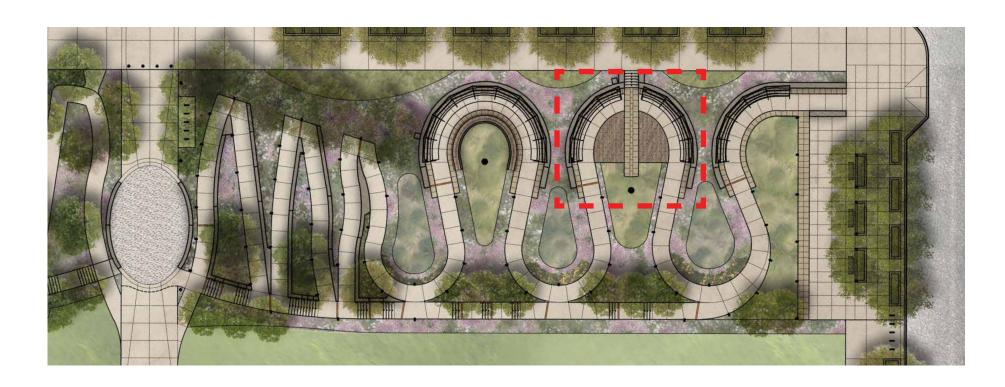
**Exterior Theatrical Speak**er with Custom Assembly Mount

**Motion Senseor Activated** 

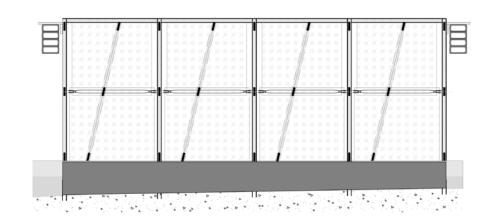


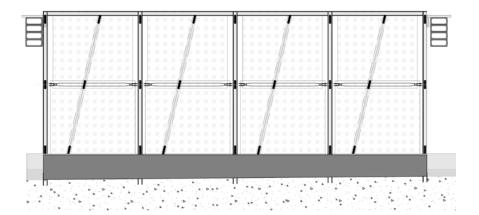
SECTION 3: URBAN OPEN SPACE DESIGN APPROACH GOALS / MATERIALS / THEATRICAL LIGHTING & AUDIO AT CURTAIN CALL





**Plan View** Curtain Call Area B Theatrical Speaker





**Elevation View** Curtain Call Area B **Theatrical Speaker** 






#### SECTION 2: PROPOSED DESIGN / RENDERED AERIAL VIEW: CURTAIN CALL & BLOCK A2 URBAN OPEN SPACE






### SECTION 2: PROPOSED DESIGN / RENDERED PERSPECTIVE VIEW: CURTAIN CALL AREA B IN SUMMER





### SECTION 2: PROPOSED DESIGN / RENDERED PERSPECTIVE VIEW: CURTAIN CALL AREA B IN WINTER





### SECTION 2: PROPOSED DESIGN / RENDERED PERSPECTIVE VIEW: CURTAIN CALL AREA C





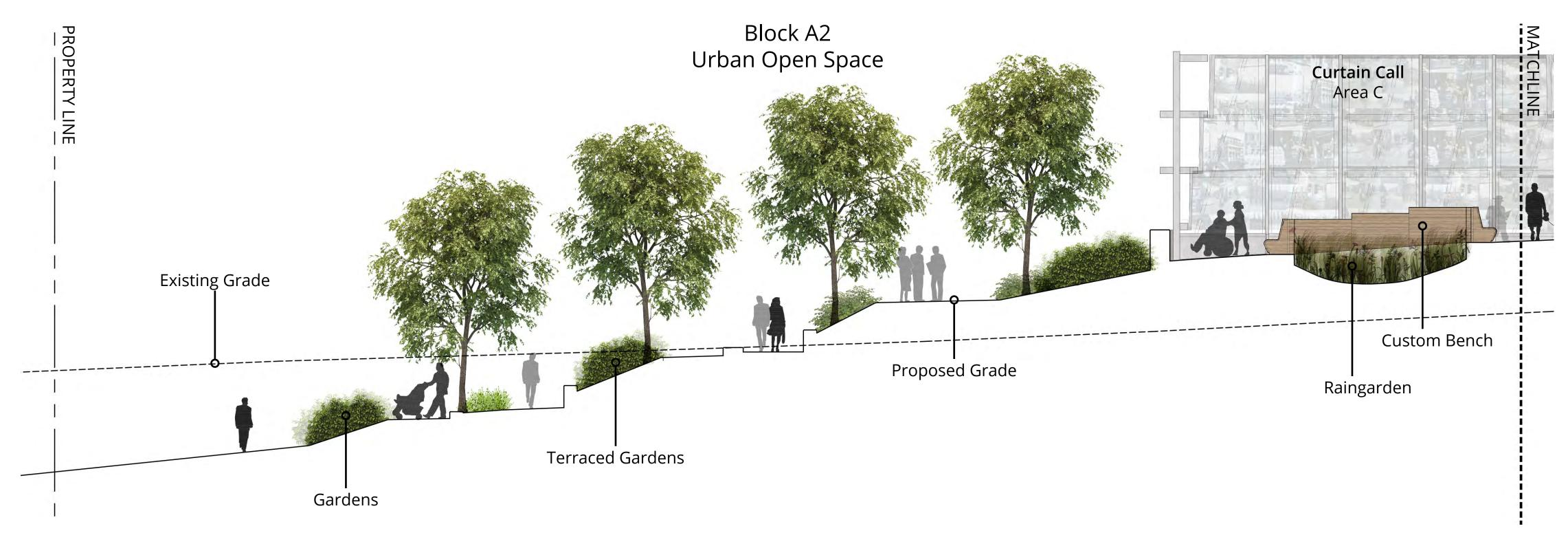
### SECTION 2: PROPOSED DESIGN / RENDERED PERSPECTIVE VIEW: CURTAIN CALL FROM CRAWFORD STREET TERRACE LOOKING WEST





## SECTION 2: PROPOSED DESIGN / RENDERED PERSPECTIVE VIEW: CURTAIN CALL FROM CRAWFORD STREET TERRACE LOOKING WEST AT NIGHT

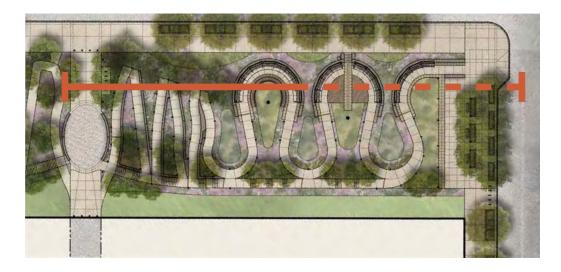
## Longitudinal Section - Part 1 - Lower Segment

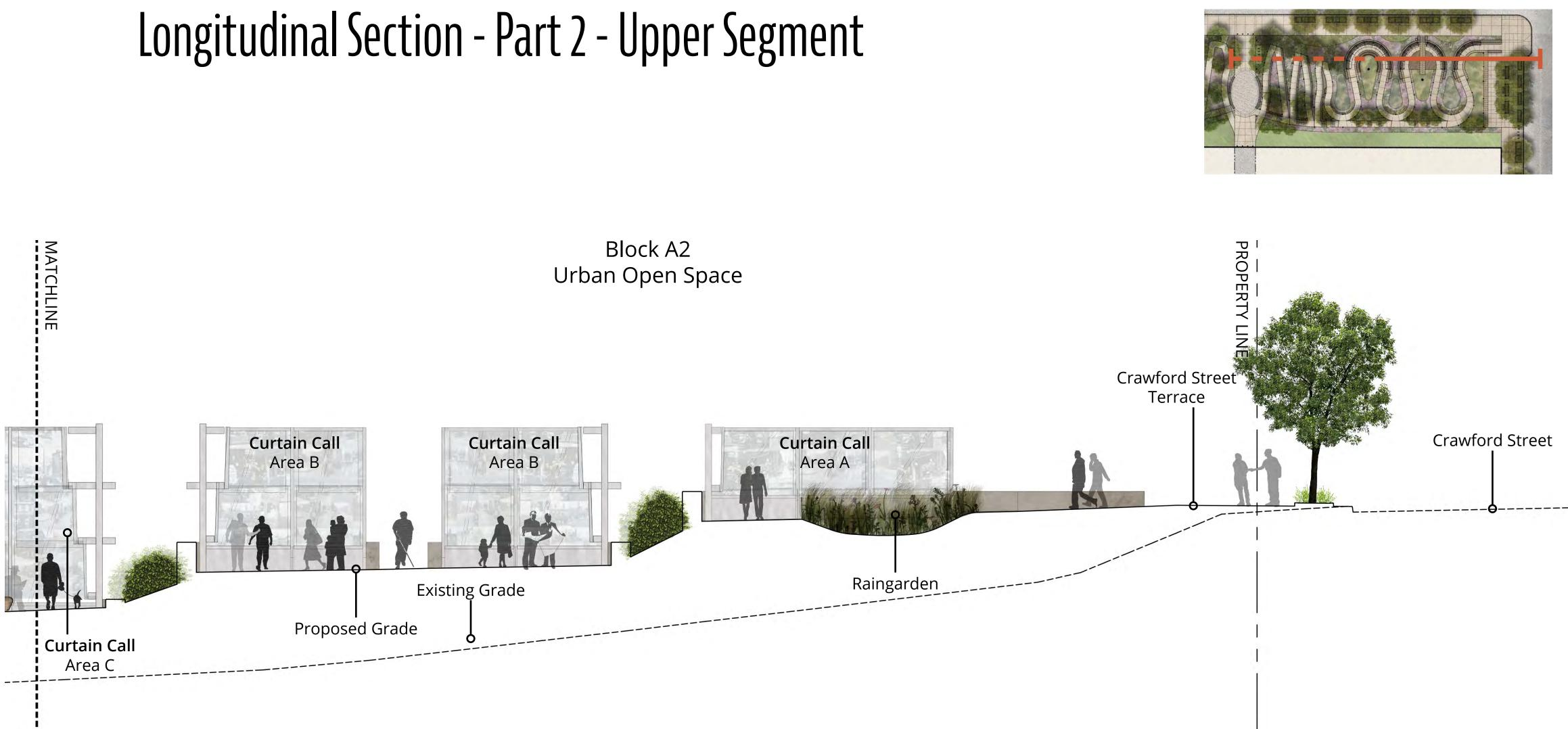




### SECTION 2: PROPOSED DESIGN / SITE SECTIONS / LONGTITUDINAL SECTION - PART 1 - LOWER SEGMENT



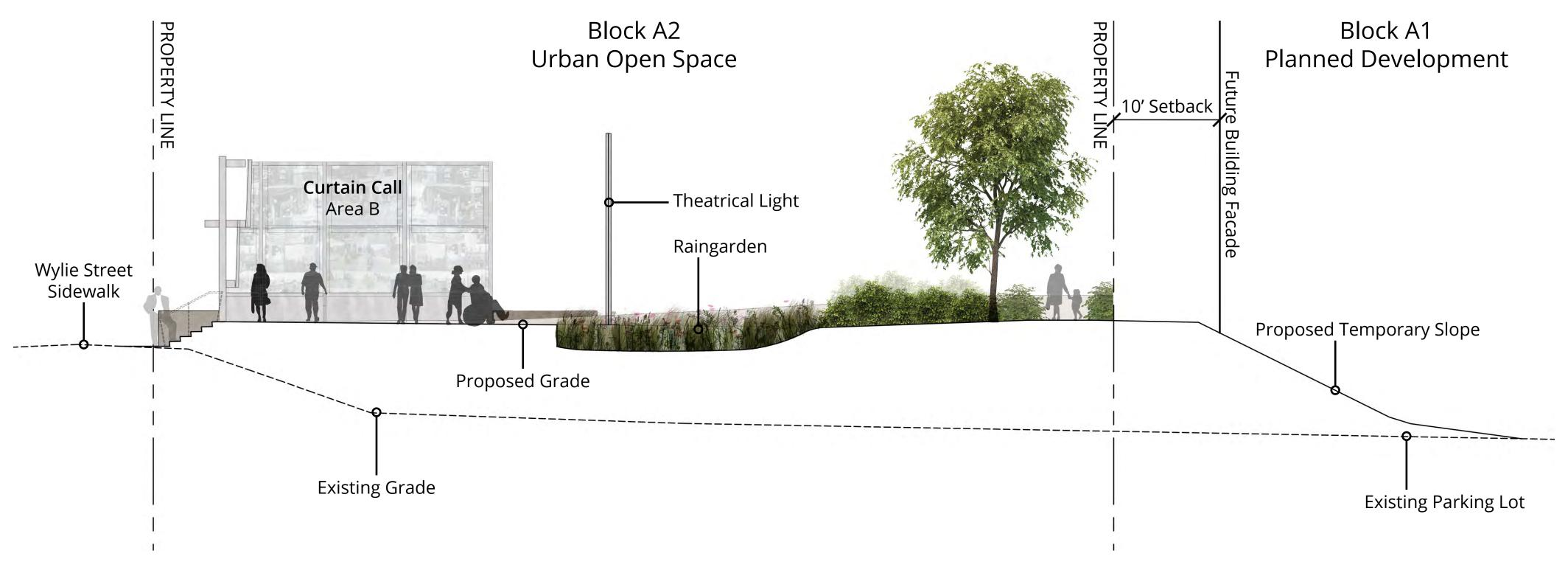






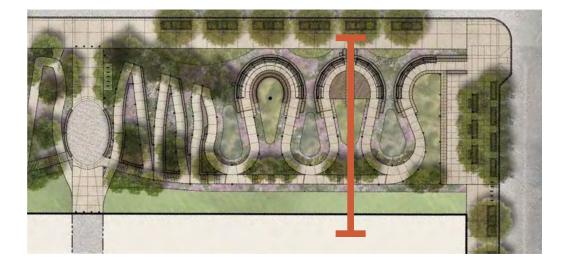
### SECTION 2: PROPOSED DESIGN / SITE SECTIONS / LONGITUDINAL SECTION - PART 2 - UPPER SEGMENT

## Cross Section at Curtain Call Area B





### SECTION 2: PROPOSED DESIGN / SITE SECTIONS / CROSS SECTION AT CURTAIN CALL AREA B



## SECTION 3: DESIGN APPROACH GOALS

# Urban Open Space Design Approach

#### UNIVERSAL ACCESSABILITY

- Full Site Interior Universally Accessible Corridor
- Block A2 Urban Open Space Universally Accessible Corridor

#### MATERIALS

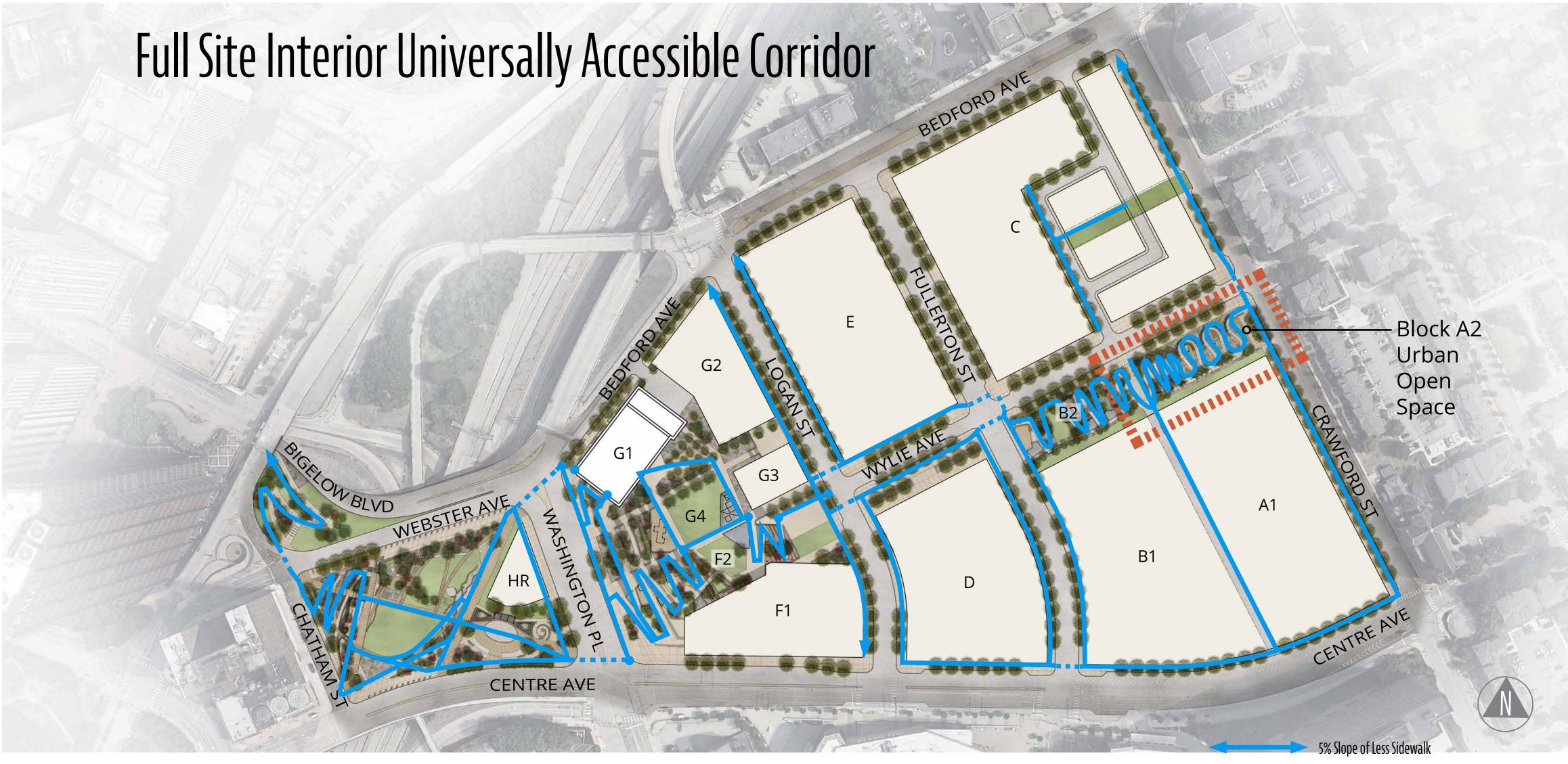
- Paving Materials
- Walls, Steps & Railings
- General Site Lighting
- Theatrical Lighting & Audio at Curtain Call



SECTION 3: URBAN OPEN SPACE DESIGN APPROACH

#### **SUSTAINABILITY**

- Located in LEED for Neighborhood Development (LEED ND) and will align with requirements of LEED ND for site and landscaping features.
- Bicycle Parking
- Integrated Stormwater Management
- Water-Efficient Landscaping with Primarily Native Planting
  Palette
- Heat-Island Reduction Tree Canopy
- Dark Sky Performance Lighting



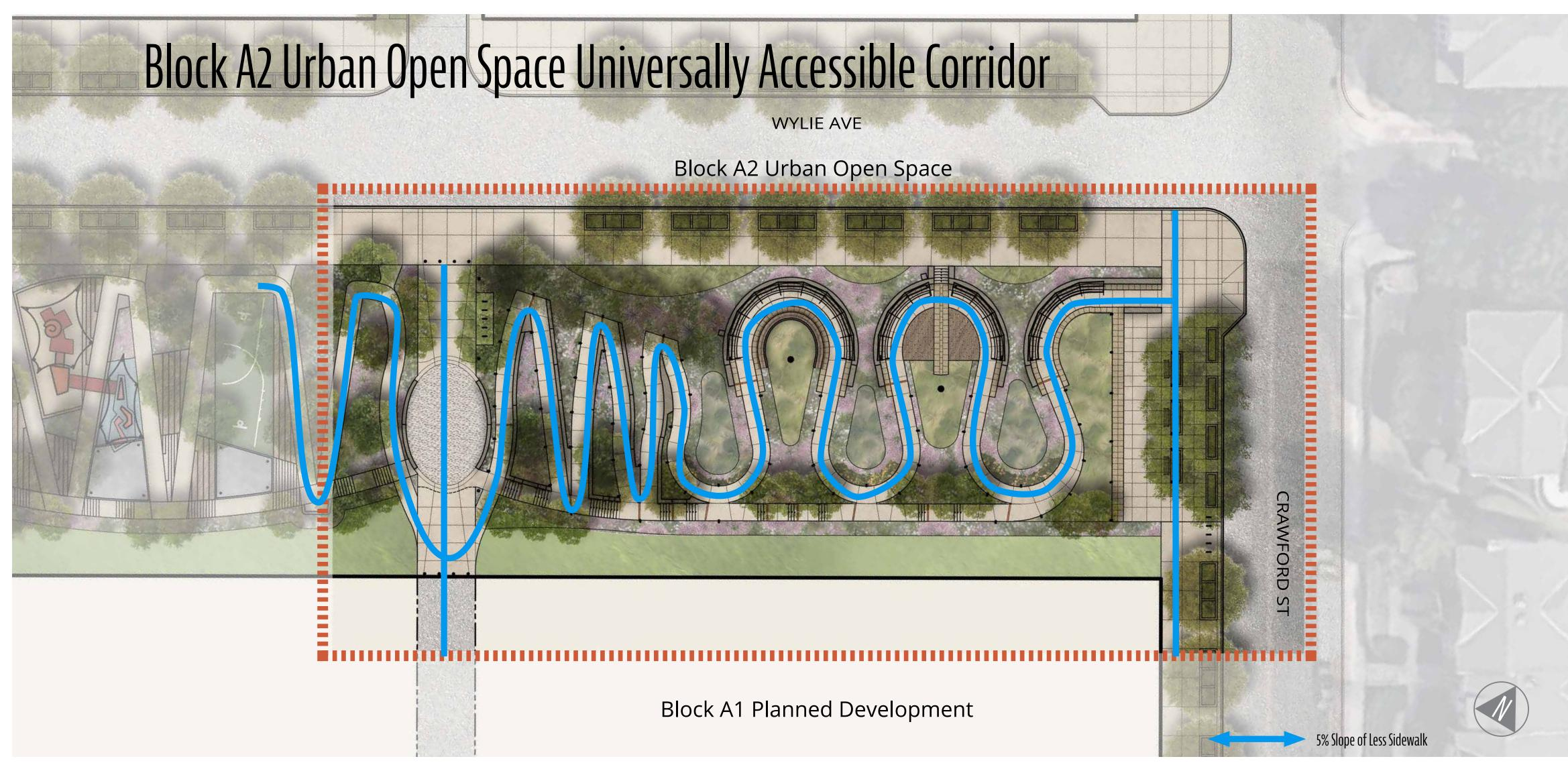


## SECTION 3: URBAN OPEN SPACE DESIGN APPROACH / UNIVERSAL ACCESSIBILITY / FULL SITE INTERIOR UNIVERSALLY ACCESSIBLE CORRIDOR



PAGE 45

**5%** Slope of Less Street Crossing






### SECTION 3: URBAN OPEN SPACE DESIGN APPROACH / UNIVERSAL ACCESSIBILITY / BLOCK A2 URBAN OPEN SPACE UNIVERSALLY ACCESSIBLE CORRIDOR



## Furnishings & Landscape Elements



Wood Seating



Litter Receptacle



SECTION 3: URBAN OPEN SPACE DESIGN APPROACH / MATERIALS / FURNISHINGS & LANDSCAPE ELEMENTS



**Bike Rack** 



Bench

## Paving Materials





**Eco-Promenade Plank Unit Paving** 



Plank Unit Paving



Exposed Aggregate Concrete



### SECTION 3: URBAN OPEN SPACE DESIGN APPROACH / MATERIALS / PAVING MATERIALS

Plank Unit Paving (Mix of Greys/Finishes)




Broom Finish Concrete




Granite Unit Pavers

## Walls, Steps & Railings



Stainless Steel Handrail



Lighted Stainless Steel Handrail




SECTION 3: URBAN OPEN SPACE DESIGN APPROACH / MATERIALS / WALLS, STEPS & RAILINGS

**Concrete Wall** 



Concrete Wall - Board Form Finish

## General Site Lighting



**Pedestrian Bollard** 



**Pedestrian Bollard** 



Pedestrian Light



SECTION 3: URBAN OPEN SPACE DESIGN APPROACH / MATERIALS / GENERAL SITE LIGHTING



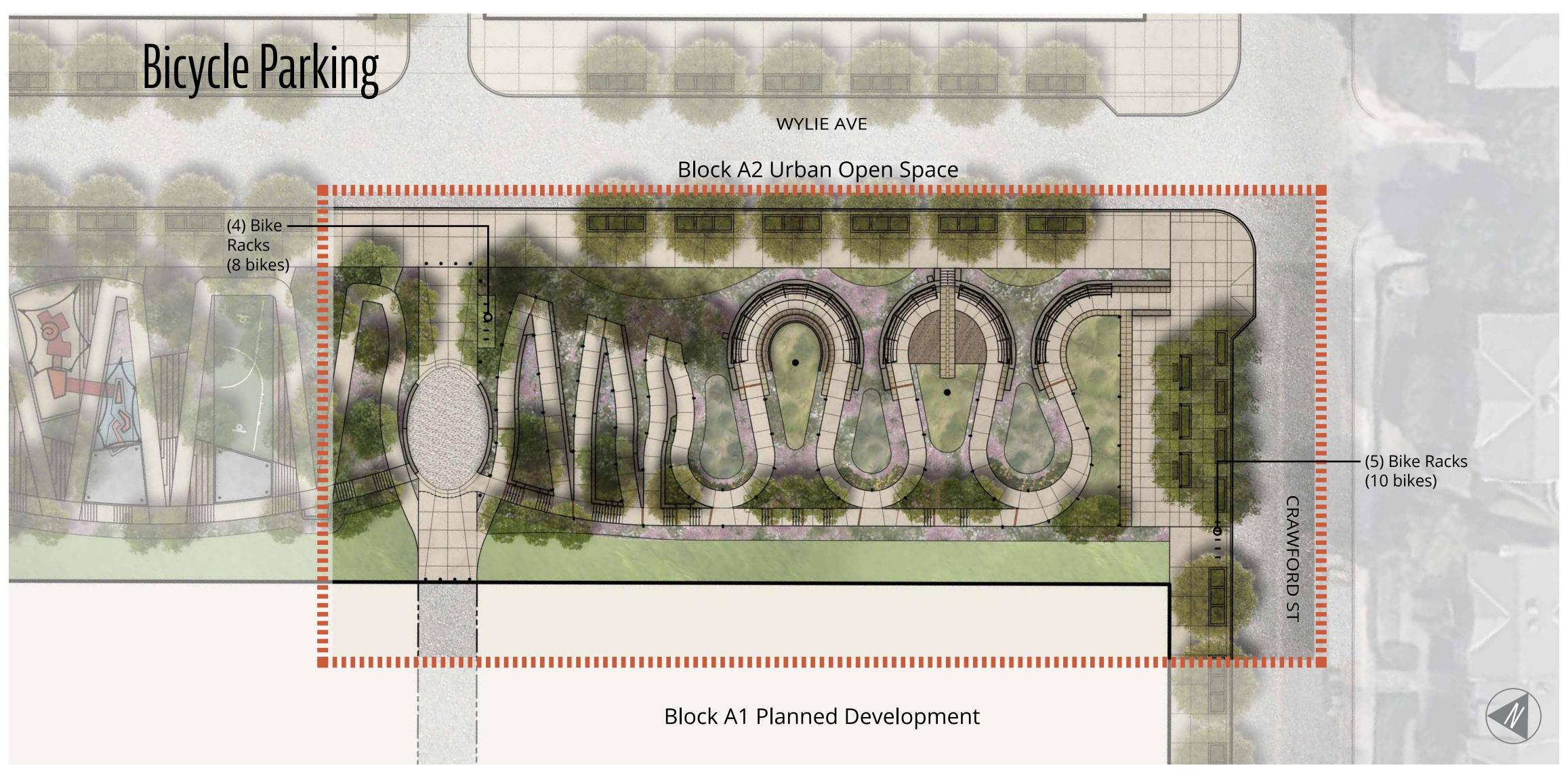
Pedestrian Light

# Sustainability

#### LEED ND ALIGNMENT

- Stormwater management using rain gardens and other strategies
- Energy-efficient dark sky lighting strategy
- Water-efficient irrigation system for landscape establishment
- Additional tree canopy to mitigate heat island
- Construction waste management to divert waste from landfill
- Erosion and sedimentation control during construction
- Provides half acre of civic open space (LEED-ND calls it 'civic or passive-use space', feel free to use the language that aligns with the overall messag
- Bike parking for 18 bicycles

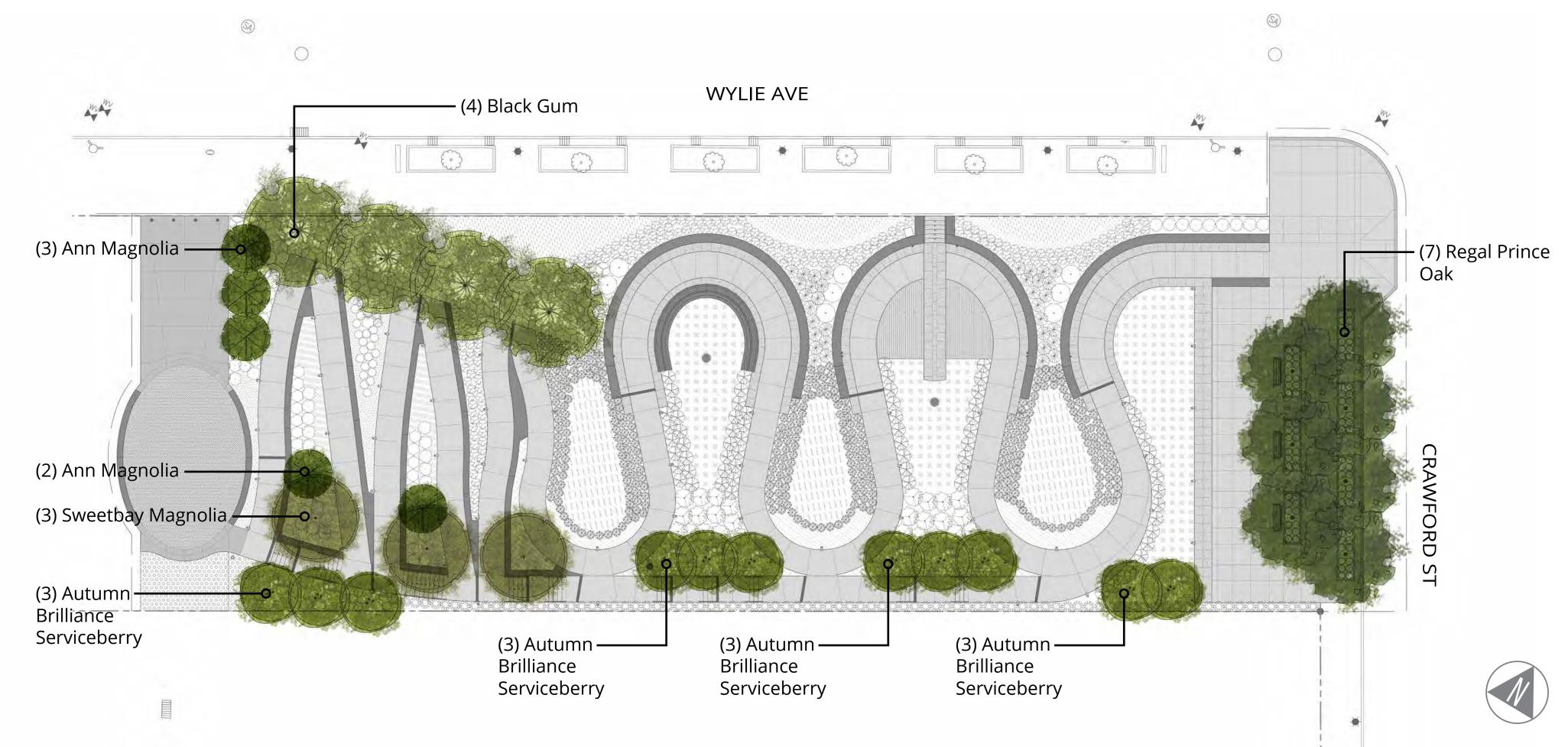






### SECTION 3:URBAN OPEN SPACE DESIGN APPROACH GOALS / SUSTAINABILITY / BICYCLE PARKING

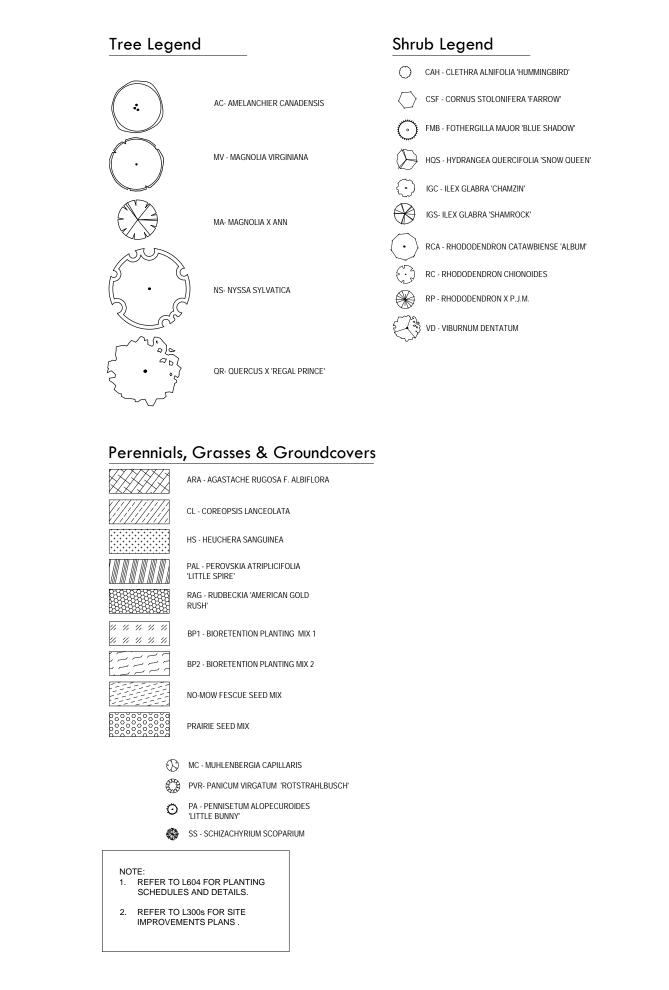
## Tree Canopy Plan





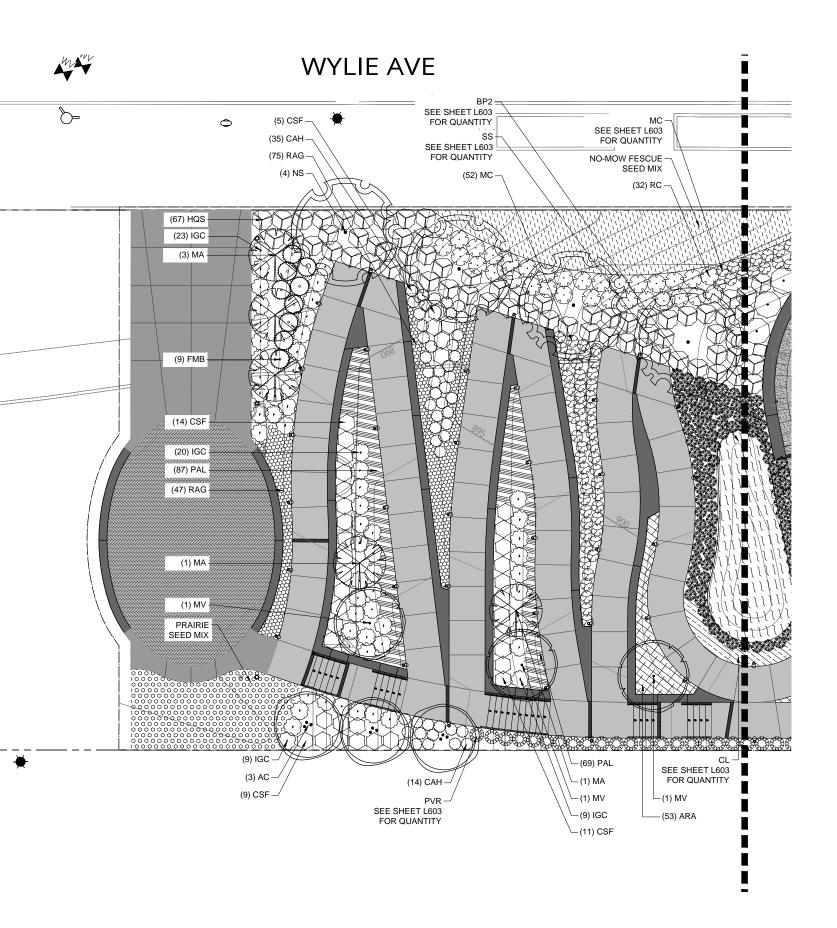
### SECTION 3:URBAN OPEN SPACE DESIGN APPROACH GOALS / SUSTAINABILITY / HEAT-ISLAND REDUCTION / TREE CANOPY PLAN

## Planting Plan



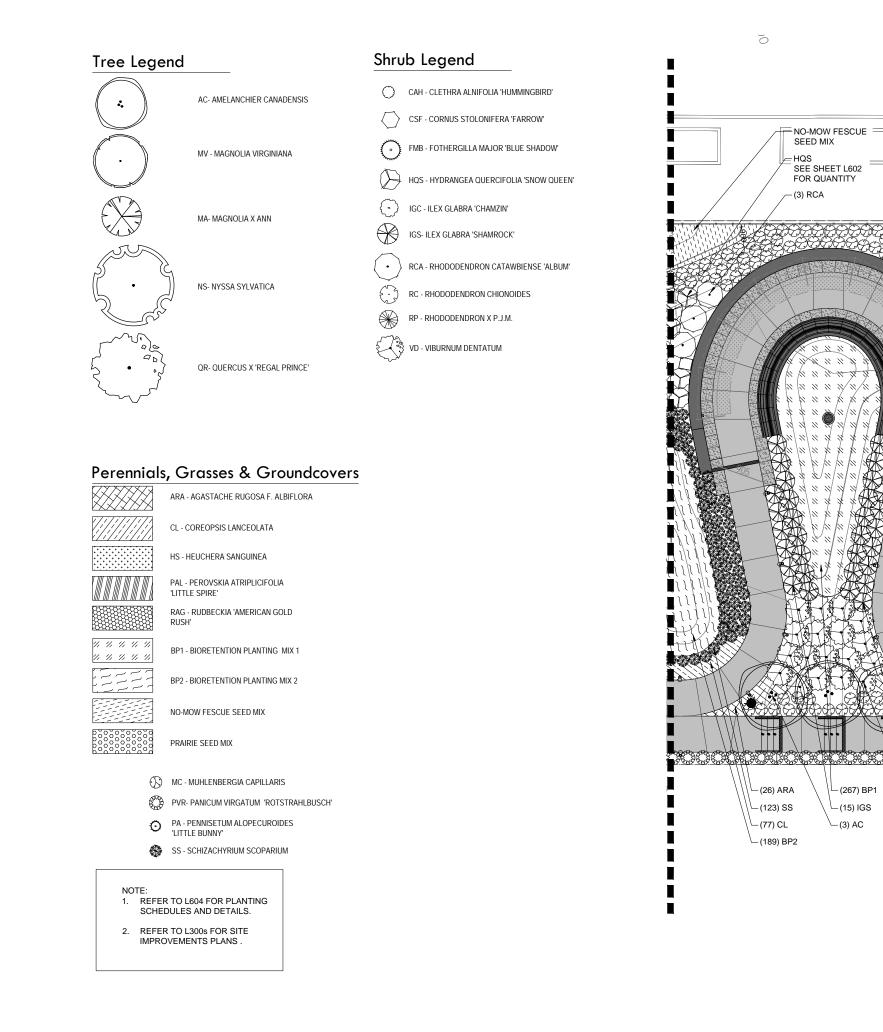


### SECTION 3:URBAN OPEN SPACE DESIGN APPROACH GOALS / SUSTAINABILITY / HEAT-ISLAND REDUCTION / PLANTING PLAN



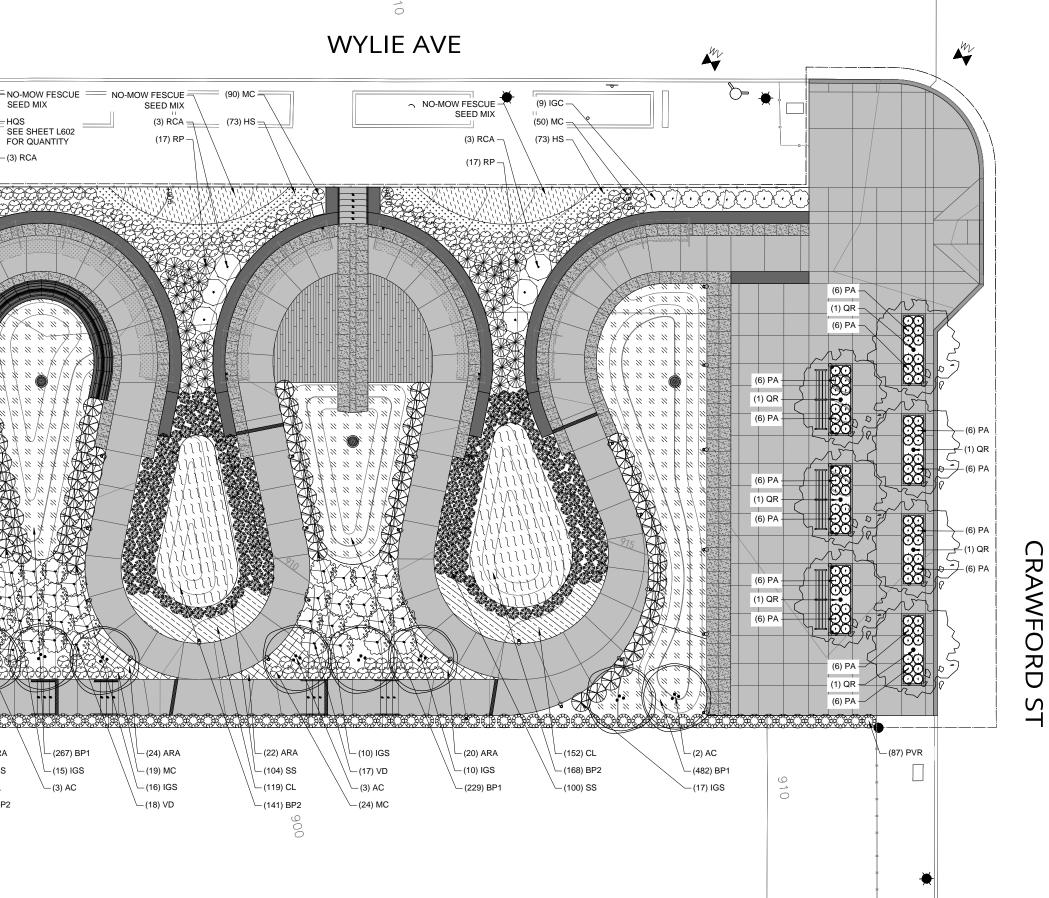


## Planting Plan





### SECTION 3: URBAN OPEN SPACE DESIGN APPROACH GOALS / SUSTAINABILITY / HEAT-ISLAND REDUCTION / PLANTING PLAN





 $\cap$ RAWFORD

#### **SCIENTIFIC NAME**

#### COMMON NAME

TREES Amelanchier x canadensis Cornus florida 'Comco No. 1' Cherokee Brave Magnolia x 'Ann' Nyssa sylvatica Quercus x 'Regal Prince'

Autumn Brilliance Serviceberry Cherokee Brave Dogwood Ann Magnolia Black Gum Regal Prince Oak



*Quercus x 'Regal Prince'* Regal Prince Oak



*Nyssa slyvatica* Black Gum



*Amelanchier x grandiflora 'Autumn Brilliance'* Autumn Brilliance Seviceberry



### SECTION 3: URBAN OPEN SPACE DESIGN APPROACH GOALS / SUSTAINABILITY / WATER-EFFICIENT LANDSCAPING WITH PRIMARILY NATIVE PLANTING PALETTE



**Magnolia x 'Ann'** Ann Magnolia



*Cornus florida 'Comco No. 1' Cherokee Brave* Cherokee Brave Dogwood

#### **SCIENTIFIC NAME**


#### COMMON NAME

SHRUBS *Clethra alnifolia 'Hummingbird' Cornus stolonifera 'Farrow' Fothergilla major 'Blue Shadow' Hydrangea Quercifolia 'Snow Queen'* 

Hummingbird Summersweet Artic Fire Red Twig Dogwood Blue Shadow Fothergilla Snow Queen Hydrangea



*Clethra alnifolia 'Hummingbird'* Hummingbird Summersweet



*Cornus stolonifera 'Farrow'* Arctic Fire Red Twig Dogwood



*Fothergilla major 'Blue Shadow'* Blue Shadow Fothergilla



## SECTION 3: URBAN OPEN SPACE DESIGN APPROACH GOALS / SUSTAINABILITY / WATER-EFFICIENT LANDSCAPING WITH PRIMARILY NATIVE PLANTING PALETTE





*Hydrangea Quercifolia 'Snow Queen'* Snow Queen Hydrangea

#### SCIENTIFIC NAME

#### **COMMON NAME**

SHRUBS Ilex glabra 'Chamzin' Rhododendron catawbiense 'Album' Rhododendron x PJM Viburnum x 'Burkwoodii'

### Nordic Inkberry Holly PJM Rhododendron Burkwood Viburnum



Ilex glabra 'Chamzin' Nordic Inkberry Holly



Rhododendron catawbiense 'Album' White Catawba Rhododendron





## SECTION 3: URBAN OPEN SPACE DESIGN APPROACH GOALS / SUSTAINABILITY / WATER-EFFICIENT LANDSCAPING WITH PRIMARILY NATIVE PLANTING PALETTE

White Catawba Rhododendron



Rhododendron x PJM PJM Rhododendron



Viburnum x 'Burkwoodii' Burkwood Viburnum

#### SCIENTIFIC NAME

### **COMMON NAME**

PERENNIALS Echinacea purpurea 'Magnus' Echinacea purpurea 'White Swan' Rudbeckia 'American Gold Rush' Sedum spectabile 'Autumn Joy' Perovskia atriplicifolia 'Little Spire'

Magnus Coneflower White Swan Coneflower Autumn Joy Stonecrop Little Spire Russian Sage



Echinacea purpurera 'Magnus' Magnus Coneflower



Echinacea purpurera 'White Swan' White Swan Coneflower



Rudbeckia 'American Gold Rush' American Gold Rush Black-Eyed Susan



### SECTION 3: URBAN OPEN SPACE DESIGN APPROACH GOALS / SUSTAINABILITY / WATER-EFFICIENT LANDSCAPING WITH PRIMARILY NATIVE PLANTING PALETTE

- American Gold Rush Black-Eyed Susan



Sedum spectabile 'Autumn Joy' Autumn Joy Stonecrop



Perovskia atriplicifolia 'Little Spire' Little Spire Russian Sage

#### SCIENTIFIC NAME

#### **COMMON NAME**

GRASSES Carex pennsylvanica Muhlenbergia capillaris Panicum virgatum 'Rotstrahbusch' Schizachyrium scoparium

#### Pennsylvania Sedge Pink Muhly Grass Red Switch Grass Little Bluestem



Carex pennsylvanica Pennsylvania Sedge



Muhlenbergia capillaris Pink Muhly Grass



Panicum virgatum 'Rotstrahbusch' Red Switch Grass

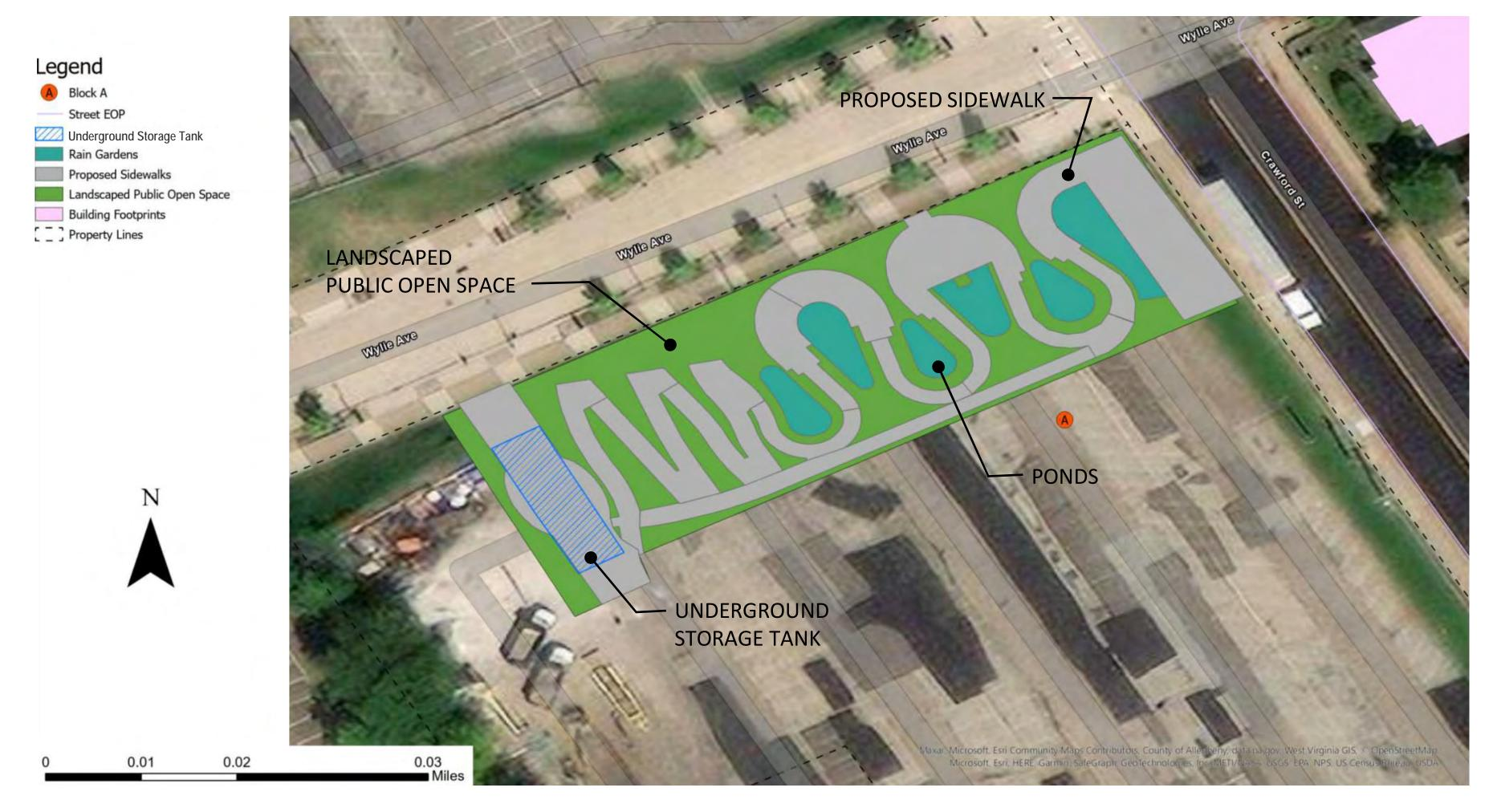


### SECTION 3: URBAN OPEN SPACE DESIGN APPROACH GOALS / SUSTAINABILITY / WATER-EFFICIENT LANDSCAPING WITH PRIMARILY NATIVE PLANTING PALETTE



Schizachyrium scoparium Little Bluestem

## Stormwater Management





### SECTION 3:URBAN OPEN SPACE DESIGN APPROACH GOALS / SUSTAINABILITY / STORMWATER MANAGEMENT

## Holistic Stormwater Management

### **OBJECTIVES**

Objectives for stormwater management are defined within the LEED ND implementation, PLDP guidance, and Sewer Facility Planning Module:

- LEED ND Retain the 85th Percentile Storm Event (For Pittsburgh is equal to 0.74" rainfall event)
- PLDP Regulatory Sections 2.3.3 Retain the first 1.2" of rainfall that falls on the impervious areas of any given site.
- SFPM Provide most of the permeable area for Block A2 (parcel 2-C-301).
- City of Pittsburgh (Stormwater Design Manual, March 2022): Volume control:
  - 1. Do not increase the 2YR -24hr event runoff.
  - 2. Remove 1.66" of rainfall from the system.
  - 3. Expand detention time as long as possible but below 72 hr.

Rate control:

1. Do not increase the peak runoff for the 1, 2, 5, 10, 25, 50, and 100 YR storm events.



#### **IMPLEMENTATION**

The implementation plan for incorporation of the stormwater goals on the Curtain Call project – Phase I will include:

- Maximize pervious spaces within parcel 2-C-301 to include ponds, grasses and vegetation. The creation of a meandering or zigzag sidewalk allows to the creation of intermediate permeable areas dedicated for ponds and green landscaped public open space. The permeable areas will allow for a net reduction of stormwater runoff from the site, detain runoff, reduce heat island effect, and create natural spaces for pedestrians.
- Integrate stormwater controls into the artistic and educational features of the Curtain Call project.
- The most significant stormwater feature planned for the Phase I will be the underground storage tank that is planned at the bottom of the stormwater network in the site. This will allow us to detain and manage rainfall events, despite the site being unsuitable for infiltration applications because of the existing fill materials.

### SECTION 3: URBAN OPEN SPACE DESIGN APPROACH GOALS / SUSTAINABILITY / STORMWATER MANAGEMENT / HOLISTIC STORMWATER MANAGEMENT

# **Construction Implementation Plan**

#### TRANSPORTATION

Please see the following diagram showing construction gates and delivery locations. All deliveries will be directed to the gates.

#### WORKER PARKING

Phase I of the Curtain Call Project could support parking on the adjacent parking lot on the same Block A. If that opportunity is not realizable, workers will be expected to use street parking and only vehicles that will deliver materials, dumpster and equipment maintenance vehicles will be permitted on site.



SECTION 3: URBAN OPEN SPACE DESIGN APPROACH GOALS / SUSTAINABILITY / STORMWATER MANAGEMENT / CONSTRUCTION IMPLEMENTATION PLAN

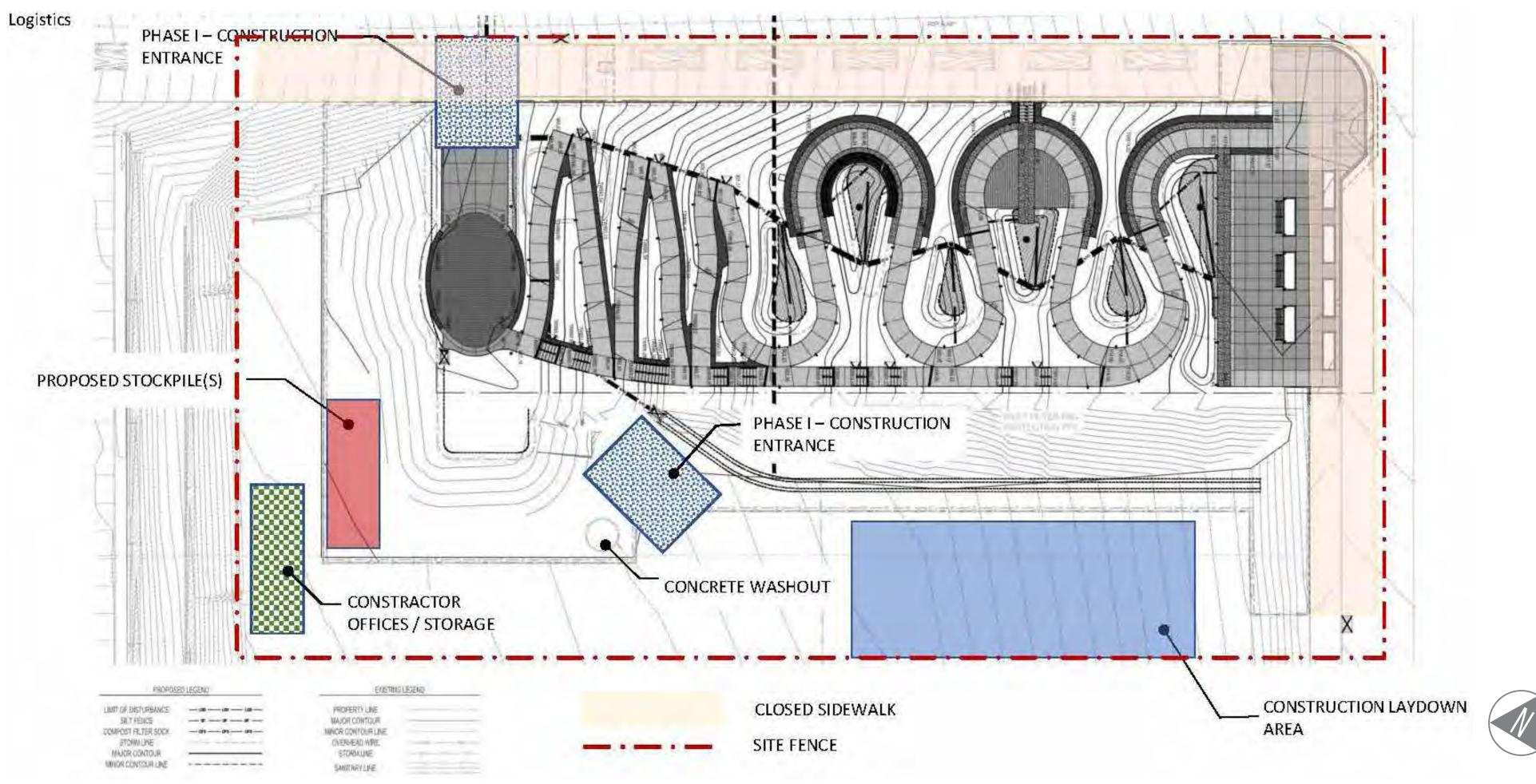
#### SITE MAINTENANCE

Please see attached diagram which shows the general proposed location of the 6'-0" chain-link worksite temporary fencing around all the construction site and the sidewalk closures. All deliveries to the site will be scheduled in advance and all visitors will be directed with signage to check-in at the job site office prior to entering the site. The proposed job site office location will be at the lower portion of the existing Block A. All workers and visitors will be required to wear all required PPE including hardhats, safety glasses, reflective clothing and proper shoes or boots. All workers and visitors will also comply with all CDC and City of Pittsburgh requirement for COVID-19. Block A/B Urban Open Space will be a drug free and alcoholfree job site.

All subcontractors are required to clean up their work areas and the job site daily. The construction manager and all subcontractors will escalate cleanup efforts. This will ensure that all materials stored on site are properly stored, secured and protected.

The entire Project team will make every effort to minimize any negative impact to the local street, surrounding areas, residents and neighborhood during the construction of this project.

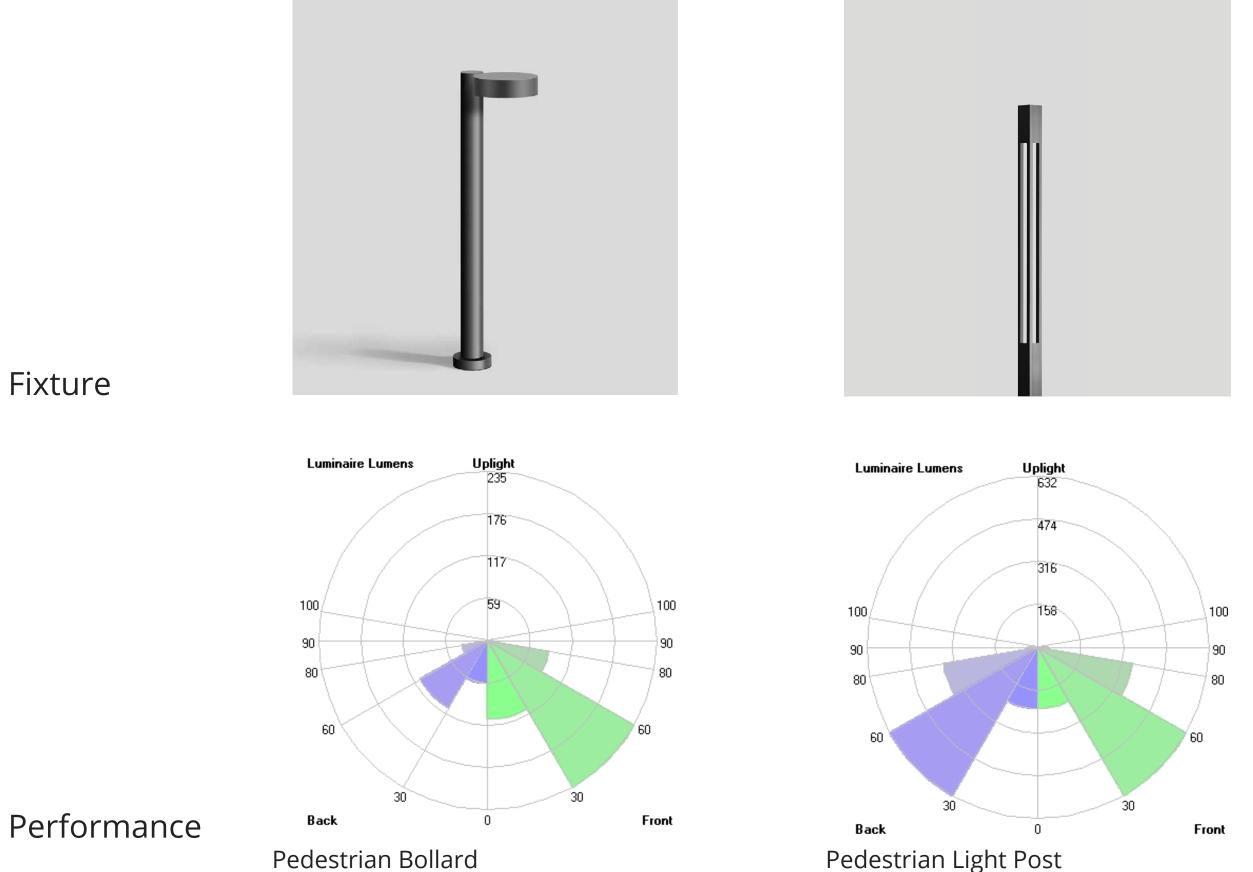
## **Construction Implementation Plan**





### SECTION 3: URBAN OPEN SPACE DESIGN APPROACH GOALS / SUSTAINABILITY / STORMWATER MANAGEMENT / CONSTRUCTION IMPLEMENTATION PLAN

## Dark Sky Perfomance Lighting



Pedestrian Light Post



Fixture

## SECTION 3: URBAN OPEN SPACE DESIGN APPROACH GOALS / SUSTAINABILITY / DARK SKY PERFORMANCE LIGHTING

## Parking & Transportation

The proposed Urban Open Space (UOS) on Block A is identified in the 2021 Pittsburgh Lower Hill Transportation Study Update. Urban Open Space is not identified as a parking demand generator and traffic is below any threshold of significance. Parking for users of the UOS will be accommodated in the onstreet parking, existing surface parking lots and structured shared use garages.



SECTION 3: URBAN OPEN SPACE DESIGN APPROACH GOALS / PARKING & TRANSPORTATION



95 South Tenth Street, Pittsburgh, Pennsylvania 15203 LBA-LA.com 412.488.8822

